



# 2010 Updated GIS Dataset of Air Quality Management Areas

Report to Defra and the Devolved Administrations

Unrestricted AEAT/ENV/R/2997 Issue Number 1 April 2010

Title 2010 Updated GIS Dataset of Air Quality Management Areas

Customer Department for Environment, Food and Rural Affairs

Welsh Assembly Government The Scottish Executive

Department of the Environment for Northern Ireland

Customer reference CPEA 15

Confidentiality, copyright and reproduction

This report is the Copyright of Defra and has been prepared by AEA Technology plc under contract to Defra dated 30/03/2004. The contents of this report may not be reproduced in whole or in part, nor passed to any organisation or person without the specific prior written permission of Defra. AEA Technology plc accepts no liability whatsoever to any third party for any loss or damage arising from any interpretation or use of the information contained in this report, or reliance on any views expressed therein.

File reference AQMA\_report\_2010\_draft

**Reference number** AEAT/ENV/R/2997- Issue 1

**AEA** 

The Gemini Building
Fermi Avenue
Harwell International Business Centre

Didcot OX11 0QR

t: 0870 190 3858 f: 0870 190 6318

AEA is a business name of AEA Technology plc

AEA is certificated to ISO9001 and ISO14001

Authors Name Justin Lingard and Sally Cooke

Approved by Name John Stedman

Signature

Date 29<sup>th</sup> April 2010

AEA iii

iv AEA

## **Executive Summary**

The present report describes the compilation of the 2010 GIS updated dataset of AQMA (Air Quality Management Area) boundaries in the UK. This new dataset includes information on changes to AQMA boundaries up to December 2009.

This dataset is annually compiled and updated on behalf of Defra by AEA and has been updated as part of the Pollution Climate Mapping Contract (CPEA15).

The information contained within the University of the West of England AQMA archive database was used to derive a list of local authorities in which the AQMAs had changed in any way since the preparation of the 2009 update (Yap 2009). In this list, **31 local authorities** had declared new AQMAs or made revisions to existing AQMAs in 2009 and **2 local authorities** had revoked some of their AQMAs. These local authorities were contacted via email and telephone to request from them a GIS dataset describing the location and boundary of their Air Quality Management Area(s). Different methods were then used to process the data received from local authorities.

The Appendices to the report contain the image maps showing the locations of the AQMAs, a lookup table of AQMA IDs and local authority names, and all attribute information for each AQMA, including the method used for processing the information received from the local authority.

In 2009, eight new Local Authorities were created by combining several smaller Local Authorities. These new authorities are Central Bedfordshire, Chester East, Cheshire West & Chester, Cornwall, Durham, Northumberland, Shropshire and Wiltshire. The AQMA dataset was updated this year to take into account these new Local Authority names and codes.

AEA v

vi AEA

# **Table of contents**

| Exe | ecutiv                                                                                                                                                                                                                               | re Summary                          | V |
|-----|--------------------------------------------------------------------------------------------------------------------------------------------------------------------------------------------------------------------------------------|-------------------------------------|---|
| 1   | Introduction  Methodology  2.1 ESRI Shapefiles  2.2 MapInfo TAB and MID/MIF files  2.3 Image Files and Other Documentation  Data Gaps and Future Updates  Dataset Copyright  AQMA Metadata and Maps  Conclusions and Recommendations | 1                                   |   |
| 2   | Met                                                                                                                                                                                                                                  | thodology                           | 2 |
|     | 2.1                                                                                                                                                                                                                                  | ESRI Shapefiles                     | 3 |
|     | 2.2                                                                                                                                                                                                                                  | MapInfo TAB and MID/MIF files       | 3 |
|     | 2.3                                                                                                                                                                                                                                  | Image Files and Other Documentation | 3 |
| 3   | Data                                                                                                                                                                                                                                 | a Gaps and Future Updates           | 4 |
| 4   | Data                                                                                                                                                                                                                                 | aset Copyright                      | 5 |
| 5   | AQI                                                                                                                                                                                                                                  | MA Metadata and Maps                | 6 |
| 6   | Cor                                                                                                                                                                                                                                  | nclusions and Recommendations       | 7 |

#### References

#### **Appendices**

| Appendix 1 | Maps Showing Locations of AQMAs     |
|------------|-------------------------------------|
| Appendix 2 | Attribute Information for Each AQMA |

AEA vii

#### 1 Introduction

This report describes the compilation of the 2010 updated dataset of AQMA (Air Quality Management Area) boundaries in the UK. This dataset is annually compiled and updated on behalf of Defra by AEA as part of the Pollution Climate Mapping Contract (CPEA15). This new dataset includes information on changes to AQMA boundaries up to December 2009.

In 2009, eight new Local Authorities were created by combining several smaller Local Authorities. These new authorities are Central Bedfordshire, Chester East, Cheshire West & Chester, Cornwall, Durham, Northumberland, Shropshire and Wiltshire. The AQMA dataset was updated this year to take into account these new Local Authority names and codes.

The previous dataset, 2009 GIS updated dataset, as described in the 2009 report (Yap 2009) was also compiled and updated on behalf of Defra by AEA as part of the Pollution Climate Mapping Contract (CPEA15). That dataset included the information on changes to AQMA boundaries up to December 2008. Before the 2008 GIS updated dataset, the previous datasets were compiled as part of the Neighbourhood Statistics on Ambient Air Quality Contract (RMP/2035).

We expect that this dataset will be useful in a variety of Defra studies assessing compliance with EU legislation and public exposure to poor air quality. There is an ongoing need for the dataset to be maintained and updated to reflect changes in AQMA declarations each year.

The datasets for 2005, 2006 and 2007 have been made available through the ONS Neighbourhood Statistics website (<a href="www.neighbourhood.statistics.gov.uk">www.neighbourhood.statistics.gov.uk</a> - select 'view or download data by topic' and navigate to 'physical environment' to find the AQMA dataset). The 2009 dataset is available from Defra's GIS unit (Carol.Hrynkiewiez@defra.gsi.gov.uk).

This report describes the method of compilation of the dataset. Maps showing the locations of the AQMAs and a list of all AQMAs are provided in the Appendices to this report.

## 2 Methodology

The information contained within the University of the West of England AQMA archive database was used to derive a list of local authorities in which the AQMAs had changed in any way since the preparation of the 2009 update (Yap 2009). In this list, **31 local authorities** had declared new AQMAs or made revisions to existing AQMAs in 2009 and **2 local authorities** had revoked some of their AQMAs. These local authorities were contacted via email and telephone to request from them a GIS dataset describing the location and boundary of their Air Quality Management Area(s). Table 2.1 below shows the list of local authorities with new AQMAs declared or changes made to existing AQMAs in 2009.

Table 2.1 Local Authorities with changes to AQMAs in 2009

| Changes to | AQMAs in 2009                             |         |                                          |
|------------|-------------------------------------------|---------|------------------------------------------|
| AQMA_ID    | LOCAL_AUTH                                | AQMA_ID | LOCAL_AUTH                               |
| 66         | BLABY DC                                  | 594     | Northampton BC                           |
| 67         | BLABY DC                                  | 595     | Northampton BC                           |
| 68         | BLABY DC                                  | 596     | Northampton BC                           |
| 120        | London Borough of Brent                   | 597     | Northampton BC                           |
| 175        | London Borough of Barking and<br>Dagenham | 598     | Northampton BC                           |
| 177        | South Oxfordshire DC                      | 599     | Worcester City Council                   |
| 211        | Liverpool City Council                    | 600     | Worcester City Council                   |
| 276        | Royal Borough of Windsor & Maidenhead     | 601     | Worcester City Council                   |
| 277        | Royal Borough of Windsor &<br>Maidenhead  | 602     | Sefton Metropolitan Borough Council      |
| 211        | ivialuei ii leau                          | 002     | Sefton Metropolitan Borough              |
| 417        | Renfrewshire                              | 603     | Council                                  |
| 440        | South Oxfordshire DC                      | 604     | Sefton Metropolitan Borough Council      |
| 450        | BLABY DC                                  | 605     | Stratford on Avon District Council       |
| 451        | BLABY DC                                  | 607     | South Hams District Council              |
| 452        | BLABY DC                                  | 608     | South Hams District Council              |
| 467        | Reading Borough Council                   | 609     | North West Leichestershire DC            |
| 524        | Dudley MBC                                | 610     | North West Leichestershire DC            |
| 527        | TORBAY BC                                 | 611     | North Lanarkshire                        |
| 532        | Rhondda Cynon Taff County<br>Borough      | 612     | Wyre Borough Council                     |
| 533        | Rhondda Cynon Taff County<br>Borough      | 613     | Royal Borough of Windsor &<br>Maidenhead |
| 534        | Rhondda Cynon Taff County<br>Borough      | 614     | North West Leichestershire DC            |
| 544        | Northampton BC                            | 615     | Cheshire West and Chester<br>Council     |
| 582        | Forest Heath District Council             | 617     | North Lincolnshire                       |
| 583        | South Oxfordshire DC                      | 618     | Bedford Borough Council                  |
| 584        | Swale Borough Council                     | 619     | Rhondda Cynon Taff County<br>Borough     |
| 586        | Cheltenham Borough Council                | 620     | Rhondda Cynon Taff County<br>Borough     |
| 587        | TEWKESBURY BC                             | 621     | Rhondda Cynon Taff County<br>Borough     |
| 589        | St Helens Metropolitan Borough Council    | 622     | Rhondda Cynon Taff County<br>Borough     |

| 590     | St Helens Metropolitan Borough<br>Council | 623     | Rhondda Cynon Taff County<br>Borough |
|---------|-------------------------------------------|---------|--------------------------------------|
| 591     | Suffolk Coastal District Council          | 624     | Lancaster City Council               |
| 592     | Northampton BC                            | 625     | Coventry City Council                |
| 593     | Northampton BC                            | 626     | Ryedale District Council             |
| Revoked |                                           |         |                                      |
| AQMA_ID | LOCAL_AUTH                                | AQMA_ID | LOCAL_AUTH                           |
| 296     | BEDFORD BC                                | 320     | Warwick DC                           |
| 323     | BEDFORD BC                                |         |                                      |

Data were received in a variety of formats: ESRI shapefiles, Adobe pdf files and images of varying formats. Data in each format required processing using a different method – described below. Table 2.2 shows how many AQMAs were processed using each method.

#### 2.1 ESRI Shapefiles

All shapefiles were firstly imported into ArcMap for processing. Some shapefiles were already in polygon format. These required no further processing.

#### 2.2 MapInfo TAB and MID/MIF files

MapInfo format files were initially converted into ESRI shapefiles using the Universal Translator tool in MapInfo. Following this the shapefiles were imported into ArcView and processed as described in the shapefile methodology.

#### 2.3 Image Files and Other Documentation

The boundaries of the AQMAs supplied as pdf files were digitised in ArcMap using the shapefiles that have been prepared internally for the purpose of Pollution Climate Mapping (PCM). The shapefiles were used as a backdrop for this digitising. These shapefiles consist of major roads, b roads and minor roads across the UK in the correct coordinates.

Table 2.2 Number of AQMAs processed using each method

| AQMA Processing                     |                                             |
|-------------------------------------|---------------------------------------------|
| File type received                  | Number of AQMAs processed using this method |
| ESRI Shapefiles                     | 58                                          |
| Image files and other documentation | 2                                           |
| MapInfo TAB and MID/MIF             | 2                                           |
| Total (All AQMAs)                   | 62                                          |

The processed shapefiles for each AQMA were assigned unique IDs. These IDs are consistent with the IDs used in the database of AQMAs held on the Air Quality Archive (<a href="https://www.airquality.co.uk/archive/laqm/laqm.php">www.airquality.co.uk/archive/laqm/laqm.php</a>). The IDs are listed in Appendices 2 and 3.

Revoked or amended AQMAs were removed from the previous years AQMA dataset. All the AQMAs were then merged together with the updated previous year AQMA dataset to form the 2010 updated United Kingdom AQMA dataset.

## 3 Data Gaps and Future Updates

Three local authorities have not yet fully contributed to the dataset and therefore any new AQMAs have not been included. The three local authorities are:

- Cornwall Council
- West Berkshire Council
- Wyre Forest District Council

The dataset will be updated again in 2011. This will be done using information from the University of the West of England database of AQMAs, and through communication with those local authorities who have made boundary changes or new declarations.

## 4 Dataset Copyright

The AQMAs that have been digitized using the OS raster maps retain the OS copyright inherent in the raster maps (© Crown Copyright. All rights reserved 2010). Defra's GIS division will distribute this dataset and provide a user license for Ordnance Survey derived data, which explains the limitations of its use. The text in the License agreement reads: "You may only use the Data for your own internal business use that is use of Data for the internal administration and operation of your business and not for any commercial purpose, and not for financial profit or gain. Financial gain would include any profit whether direct or indirect, or benefit from the use or publication of the Data in any form".

## 5 AQMA Metadata and Maps

The table below provides descriptions of the field names used in the AQMA GIS dataset.

Table 5.1 The AQMA GIS dataset

| AQMA GIS dataset |                                                                                                                    |
|------------------|--------------------------------------------------------------------------------------------------------------------|
| Field Name       | Description                                                                                                        |
| La_ID            | Unique ID for each local authority                                                                                 |
| Aqma_ID          | Unique ID for each Air Quality Management Area                                                                     |
| Local Authority  | Local authority name                                                                                               |
| Title            | Air Quality Management Area name                                                                                   |
| Description      | Written description of the extent of the Air Quality Management Area boundary                                      |
| Processing       | Initial format of the AQMA data obtained from the Local Authority and indication of the processing method utilised |
| New or revised   | 1 to indicate that this AQMA is new or revised for 2010                                                            |
| NO2              | 1 to indicate that the AQMA was declared for NO <sub>2</sub>                                                       |
| PM10             | 1 to indicate that the AQMA was declared for PM <sub>10</sub>                                                      |
| SO2              | 1 to indicate that the AQMA was declared for SO <sub>2</sub>                                                       |
| Benzene          | 1 to indicate that the AQMA was declared for Benzene                                                               |
| Area_m2          | The area of each Air Quality Management Area (m <sup>2</sup> )                                                     |
| Area_km2         | The area of each Air Quality Management Area (km²)                                                                 |

Appendix 1 contains maps showing the locations of the AQMAs. A selection of maps is provided to illustrate the dataset. However, it is not possible to show the full details in this format. The reader is referred to the AQMA shapefile (available from Defra – see above) to fully appreciate the detail.

Appendix 2 contains attribute information for each AQMA, including the local authority name and the method used for processing the information received from the local authority. It also shows which AQMAs are new or revised in the 2010 dataset compared to 2009.

#### 6 Conclusions and Recommendations

This report describes the 2010 updated United Kingdom AQMA dataset compiled for Defra and the Devolved Administrations.

It is important that the dataset remains accurate for future use.

We recommend that dataset be updated annually to ensure it is complete and accurate.

Therefore, the dataset will be updated in 2011 on behalf of Defra and the Devolved Administrations.

There are currently three AQMAs missing from the dataset. They are:

- Bodmin AQMA (Cornwall Council)
- Newbury AQMA (West Berkshire Council)
- Kidderminster (Ring Road) AQMA (Wyre Forest District Council)

These AQMAs will, if possible, be included in the 2011 version of the dataset.

# References

| AEA/ENV/R/2656 Issue 1. | GIS | Dataset | OI | AII | Quality | wanagements | Areas | героп. | AEA | recnnology. | кероп |
|-------------------------|-----|---------|----|-----|---------|-------------|-------|--------|-----|-------------|-------|
|                         |     |         |    |     |         |             |       |        |     |             |       |
|                         |     |         |    |     |         |             |       |        |     |             |       |
|                         |     |         |    |     |         |             |       |        |     |             |       |
|                         |     |         |    |     |         |             |       |        |     |             |       |
|                         |     |         |    |     |         |             |       |        |     |             |       |
|                         |     |         |    |     |         |             |       |        |     |             |       |
|                         |     |         |    |     |         |             |       |        |     |             |       |
|                         |     |         |    |     |         |             |       |        |     |             |       |
|                         |     |         |    |     |         |             |       |        |     |             |       |
|                         |     |         |    |     |         |             |       |        |     |             |       |
|                         |     |         |    |     |         |             |       |        |     |             |       |
|                         |     |         |    |     |         |             |       |        |     |             |       |
|                         |     |         |    |     |         |             |       |        |     |             |       |
|                         |     |         |    |     |         |             |       |        |     |             |       |
|                         |     |         |    |     |         |             |       |        |     |             |       |
|                         |     |         |    |     |         |             |       |        |     |             |       |
|                         |     |         |    |     |         |             |       |        |     |             |       |
|                         |     |         |    |     |         |             |       |        |     |             |       |
|                         |     |         |    |     |         |             |       |        |     |             |       |
|                         |     |         |    |     |         |             |       |        |     |             |       |
|                         |     |         |    |     |         |             |       |        |     |             |       |
|                         |     |         |    |     |         |             |       |        |     |             |       |

# **Appendices**

Appendix 1: Maps Showing Locations of AQMAs

Appendix 2: Attribute Information for Each AQMA

## **Appendix 1**

## Maps Showing Locations of AQMAs

#### List of Maps in Appendix 1

- Figure 1: Map showing all Air Quality Management Areas in the United Kingdom.
- Figure 2: AQMAs of London and surrounding area.
- Figure 3: AQMAs of Liverpool, Blackburn, Cheshire East, Cheshire West & Chester, Preston, South Ribble, Warrington, Burnley, Calderdale, Sefton, St Helens and the Greater Manchester area.
- Figure 4: AQMAs of Birmingham, Sandwell, Walsall, Warwick, Lichfield, Cannock Chase, Dudley, North Warwickshire, Wolverhampton, South Staffordshire, Wyre Forest, Coventry, Rugby, Stratford on Avon, Nuneaton, Harborough and Bromsgrove.
- Figure 5: AQMAs of City of Bristol, Cardiff, Neath Port Talbot, Swansea, Caerphilly, Taunton, Rhonddda Cynon Taff, Bath and North East Somerset, South Somerset, Wiltshire, Monmouthshire and Newport.
- Figure 6: AQMAs of Glasgow, Edinburgh, Falkirk, Dundee, East Dunbartonshire, North Lanarkshire, South Lanarkshire, Perth and Kinross, Fife, Midlothian and Renfrewshire.
- Figure 7: AQMAs of Antrim, Ballymena, Ballymoney, Newtonwabbey and Belfast.
- Figure 8: AQMAs of Leeds, Sheffield, Rotherham, Bolsover, Doncaster, Barnsley, York and Wakefield City.
- Figure 9: AQMAs of Leicester City, Blaby, Broxtowe, Charnwood, North West Leicestershire, Derby City, Erewash, Rushcliffe, and Nottingham City.

Note: The numbers on the maps refer to AQMA IDs.

Appendix 2 provides a lookup for the AQMA IDs to Local Authority names and other AQMA information.

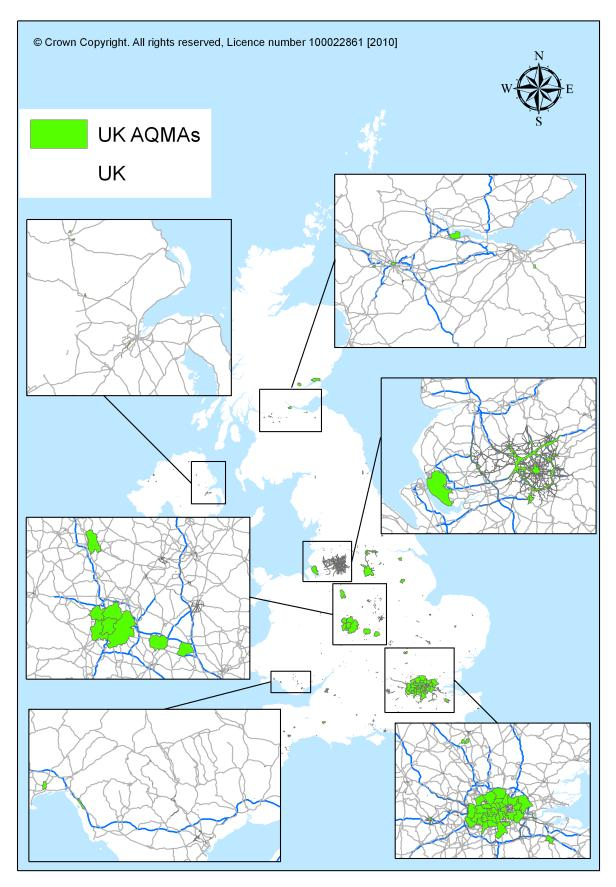


Figure 1: Map showing all Air Quality Management Areas in the United Kingdom

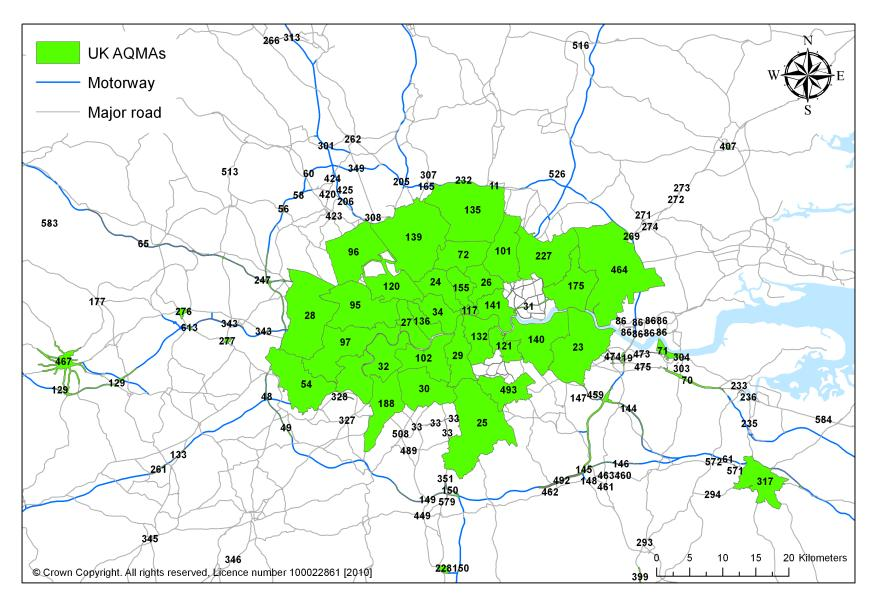


Figure 2: AQMAs of London and surrounding area.

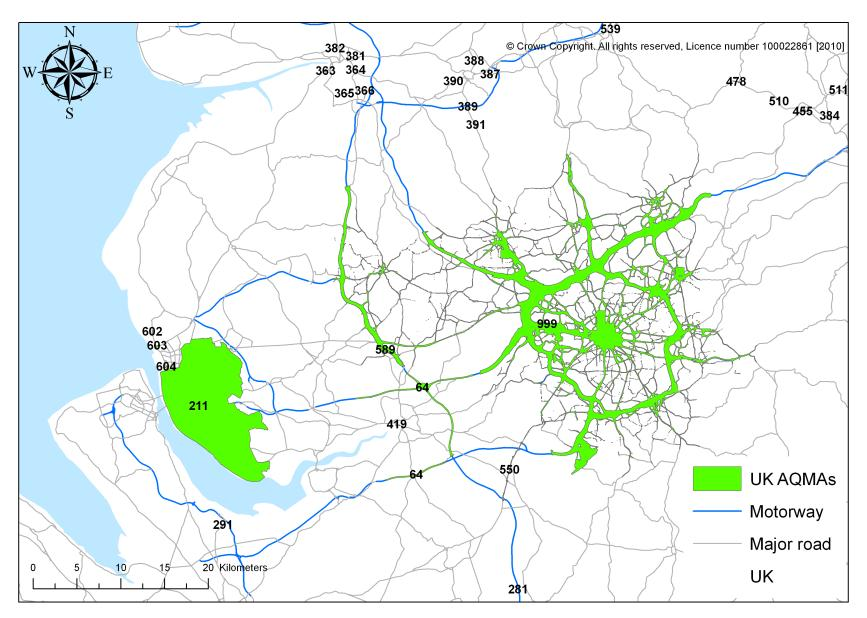


Figure 3: AQMAs of Liverpool, Blackburn, Cheshire East, Cheshire West & Chester, Preston, South Ribble, Warrington, Burnley, Calderdale, Sefton, St Helens and the Greater Manchester area.

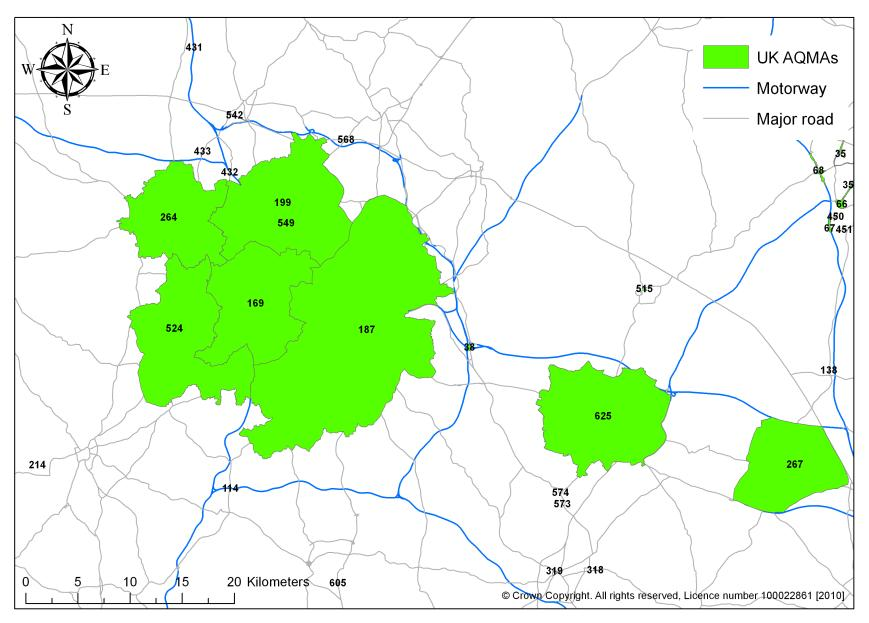


Figure 4: AQMAs of Birmingham, Sandwell, Walsall, Warwick, Lichfield, Cannock Chase, Dudley, North Warwickshire, Wolverhampton, South Staffordshire, Wyre Forest, Coventry, Rugby, Stratford on Avon, Nuneaton, Harborough and Bromsgrove.

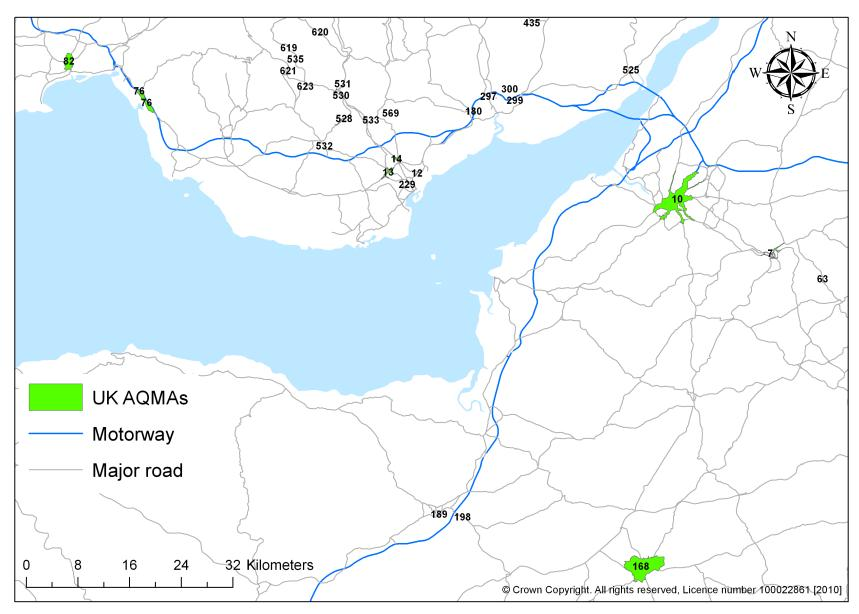


Figure 5: AQMAs of City of Bristol, Cardiff, Neath Port Talbot, Swansea, Caerphilly, Taunton, Rhonddda Cynon Taff, Bath and North East Somerset, South Somerset, Wiltshire, Monmouthshire and Newport.

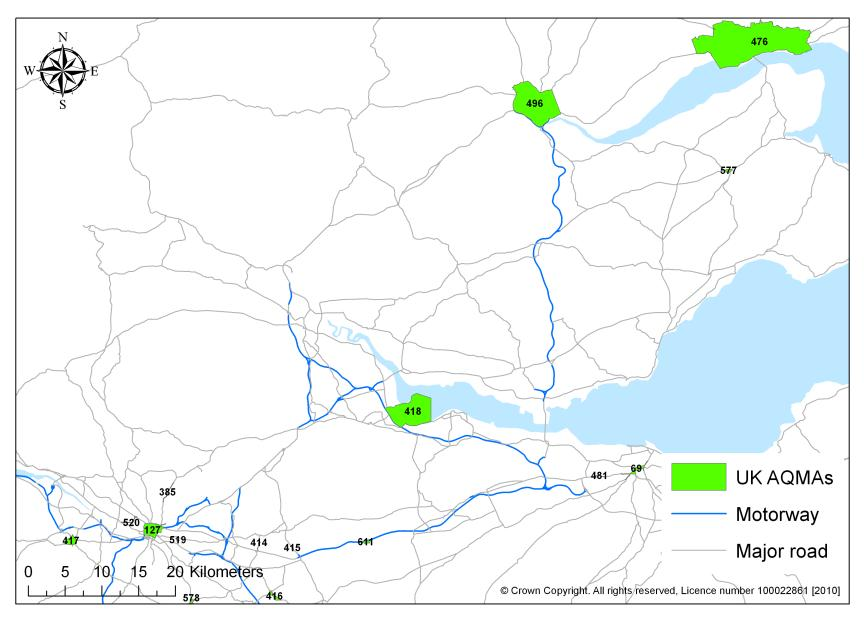


Figure 6: AQMAs of Glasgow, Edinburgh, Falkirk, Dundee, East Dunbartonshire, North Lanarkshire, South Lanarkshire, Perth and Kinross, Fife, Midlothian and Renfrewshire.

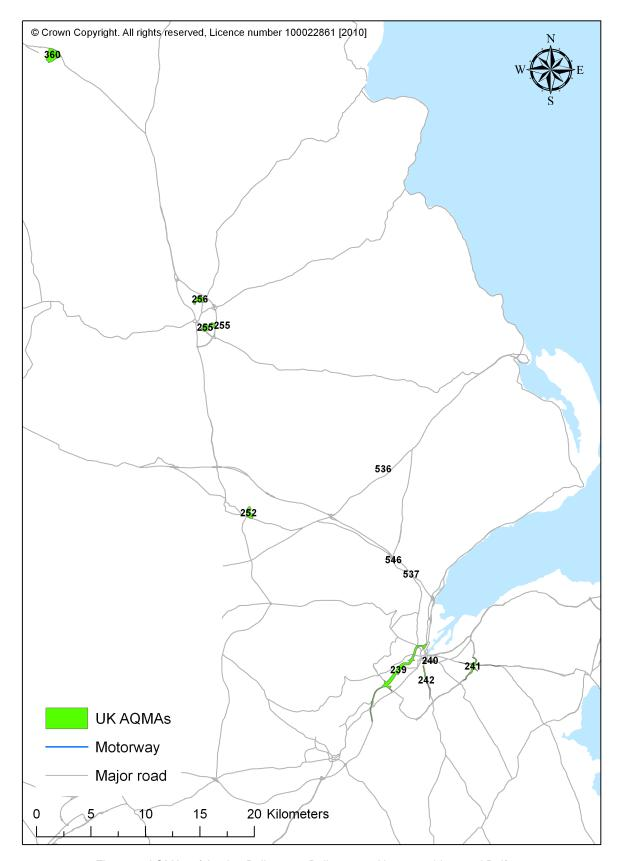


Figure 7: AQMAs of Antrim, Ballymena, Ballymoney, Newtonwabbey and Belfast.

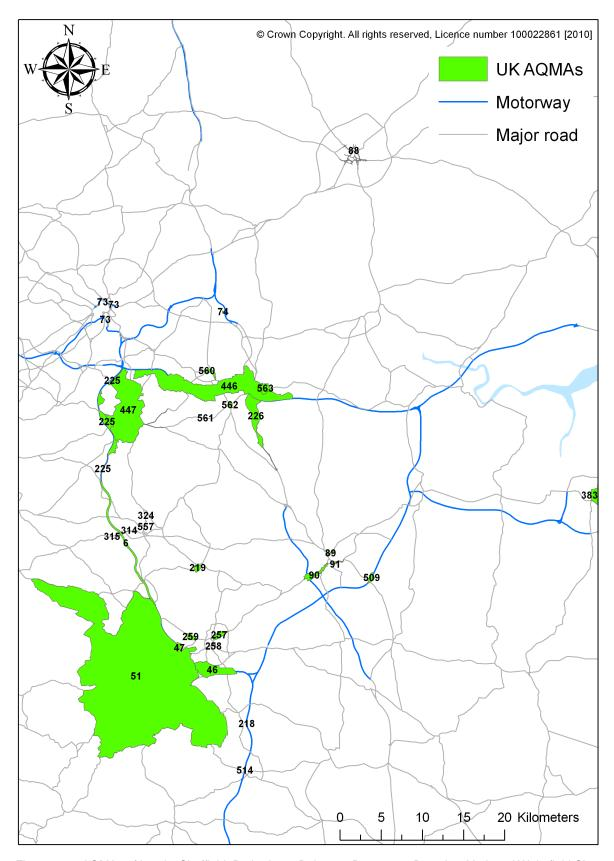


Figure 8: AQMAs of Leeds, Sheffield, Rotherham, Bolsover, Doncaster, Barnsley, York and Wakefield City.

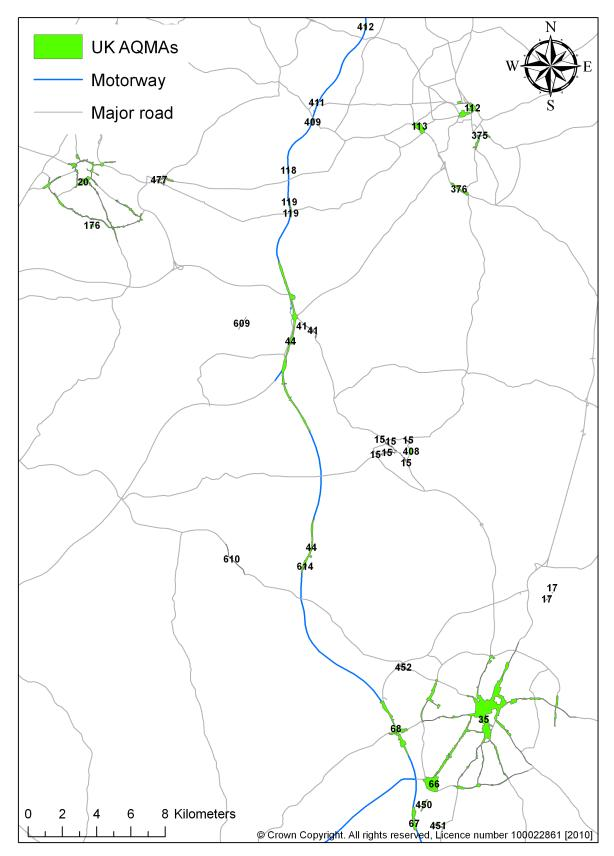


Figure 9: AQMAs of Leicester City, Blaby, Broxtowe, Charnwood, North West Leicestershire, Derby City, Erewash, Rushcliffe, and Nottingham City.

# **Appendix 2**

## **Attribute Information for Each AQMA**

(Listed according to AQMA ID)

|        | 4044 15 | LOGAL AUTU                   | TIT. 5              | DECORUDE                                                                                  | PROGRAMA     | NEW DEVICE | Noo | DM40 | 000 | DENZENE |
|--------|---------|------------------------------|---------------------|-------------------------------------------------------------------------------------------|--------------|------------|-----|------|-----|---------|
| _LA_ID | AQMA_ID | LOCAL_AUTH                   | TITLE               | DESCRIPTIO  Market St, Union St, King St (between                                         | PROCESSING   | NEW_REVISE | NO2 | PM10 | SO2 | BENZENE |
|        |         |                              |                     | Castle St and Roslin Terrace), Virginia St,                                               |              |            |     |      |     |         |
|        |         |                              |                     | Commerce St, Guild St (between Market St and Stirling St) and Holburn St (between         |              |            |     |      |     |         |
| 359    | 1       | ABERDEEN CITY                | Aberdeen AQMA       | Great Southern Road and Union St).                                                        | Digitised    | 0          | 1   | 1    | 0   | 0       |
|        |         |                              |                     | An area along the M1 between Junction 35a                                                 |              |            |     |      |     |         |
|        |         |                              |                     | and Junction 38, including Haigh, Darton, Cawthorne Dike, Higham, Dodworth,               |              |            |     |      |     |         |
|        |         |                              |                     | Gilroyd, Rockley, Birdwell, and Tankersley.                                               |              |            |     |      |     |         |
| 40     |         | DADNICI EV MDC               | Damalau AOMA Na 4   | The area extends 100m either side of the                                                  | Maninta      | 0          | 1   |      | _   | 0       |
| 10     | 6       | BARNSLEY MBC                 | Barnsley AQMA No.1  | central reservation.  An area which covers the major road                                 | Mapinfo      | 0          | 1   | 0    | 0   | 0       |
|        |         |                              |                     | network in Bath, encompassing any                                                         |              |            |     |      |     |         |
| 45     | _       | Dath and North Foot Comment  | D-th AOMA           | buildings whose facades are within the area                                               | Ob an a file |            |     |      |     | 0       |
| 15     | 7       | Bath and North East Somerset | Bath AQMA           | outlined on the map.  The AQMA encompasses twelve properties                              | Shapefile    | 0          | 1   | 0    | 0   | 0       |
|        |         |                              |                     | and their gardens, 1-23 (odd) Carter Lane                                                 |              |            |     |      |     |         |
|        |         |                              |                     | East, South Normanton on the east side of                                                 |              |            |     |      |     |         |
|        |         |                              | South Normanton     | the M1 Motorway. The area extends 100m east of the main carriageway (not the              |              |            |     |      |     |         |
| 23     | 8       | BOLSOVER DC                  | AQMA                | sliproad).                                                                                | Shapefile    | 0          | 1   | 0    | 0   | 0       |
|        |         |                              |                     | The AQMA follows the A16 trunk road                                                       |              |            |     |      |     |         |
|        |         |                              |                     | through the centre of town encompassing properties on either side. It extends from        |              |            |     |      |     |         |
|        |         |                              |                     | Queen Street roundabout through to the                                                    |              |            |     |      |     |         |
| 07     |         | DOCTON DO                    | D                   | intersection of John Adams Way and Main                                                   | 0, "         |            |     |      |     | •       |
| 27     | 9       | BOSTON BC                    | Boston AQMA         | Ridge East.                                                                               | Shapefile    | 0          | 1   | 0    | 0   | 0       |
|        |         |                              |                     | An area soversing the city centre and north                                               |              |            |     |      |     |         |
| 36     | 10      | Bristol City Council         | Bristol AQMA        | An area coversing the city centre and parts of the main radial roads (including the M32). | Shapefile    | 0          | 1   | 1    | 0   | 0       |
|        |         | 2dis. disy double.           | 2.1001714.1111      | or the main radia. reade (melading the mell).                                             | - Chapelino  |            |     |      | Ť   |         |
|        |         |                              |                     |                                                                                           |              |            |     |      |     |         |
|        |         |                              |                     | A number of residential properties close to the M25, including Arlington Crescent,        |              |            |     |      |     |         |
|        |         |                              | Broxbourne AQMA No. | Parkside and nos. 13-21 High Street,                                                      |              |            |     |      |     |         |
| 39     | 11      | BROXBOURNE BC                | 1                   | Waltham Cross.                                                                            | Mapinfo      | 0          | 1   | 1    | 0   | 0       |
|        |         |                              |                     |                                                                                           |              |            |     |      |     |         |
|        |         |                              |                     |                                                                                           |              |            |     |      |     |         |
| 394    | 12      | CARDIFF COUNTY COUNCIL       | Newport Road AQMA   | A number of residential properties along the A4161 Newport Road, Cardiff.                 | Dxf file     | 0          | 1   | 0    | 0   | 0       |
| 394    | 12      | CANDIFF COUNTY COUNCIL       | Newport Road AQIVIA | A number of residential premises along the                                                | DAI IIIE     | 0          | ı   | U    | U   | U       |
|        |         |                              |                     | A48 (Cowbridge Road West, Western                                                         |              |            |     |      |     |         |
| 394    | 13      | CARDIFF COUNTY COUNCIL       | Cardiff West AQMA   | Avenue) and A4119 through Llandaff Village (Cardiff Road).                                | Dxf file     | 0          | 1   | 0    | 0   | 0       |
| 394    | 13      | CARDIFF COUNTY COUNCIL       | Carulli West AQIVIA | (Caruiii R0au).                                                                           | DXI IIIE     | U          | ı   | U    | U   | U       |

| _LA_ID | AQMA_ID | LOCAL_AUTH                   | TITLE                              | DESCRIPTIO                                                                                                                                                                                                     | PROCESSING          | NEW_REVISE | NO2 | PM10 | SO2 | BENZENE |
|--------|---------|------------------------------|------------------------------------|----------------------------------------------------------------------------------------------------------------------------------------------------------------------------------------------------------------|---------------------|------------|-----|------|-----|---------|
| 394    | 14      | CARDIFF COUNTY COUNCIL       | The Philog AQMA                    | A number of residential premises along the A470 (Manor Way, The Philog, Birchgrove Road and Caerphilly Road).                                                                                                  | Dxf file            | 0          | 1   | 0    | 0   | 0       |
| 52     | 15      | CHARNWOOD BC                 | Loughborough AQMA                  | Residential properties along the main arterial routes through Loughborough.                                                                                                                                    | Mapinfo             | 0          | 1   | 0    | 0   | 0       |
| 52     | 17      | CHARNWOOD BC                 | Syston AQMA                        | Residential properties along the main road through Syston.                                                                                                                                                     | Mapinfo             | 0          | 1   | 0    | 0   | 0       |
| 64     | 18      | COLCHESTER BC                | Colchester AQMA                    | A small number of residential and commercial properties along the northern end of the B1025 Mersea Road in Colchester.                                                                                         | Mapinfo             | 0          | 1   | 0    | 0   | 0       |
| 75     | 19      | DARTFORD BC                  | Dartford AQMA                      | A corridor approximately 250m wide along the A282 Dartford Tunnel Approach Road from junction 1a to 300m south of junction 1b.                                                                                 | Shapefile           | 0          | 1   | 1    | 0   | 0       |
| 77     | 20      | DERBY CITY COUNCIL           | Derby NO2 AQMA No.1:<br>Ring Roads | An AQMA encompassing the Inner and Outer Ring-Roads in the city, as well as some sections of radial roads and the entire length of Osmaston Road.                                                              | Shapefile           | 0          | 1   | 0    | 0   | 0       |
| 126    | 22      | HEREFORDSHIRE COUNCIL        | Hereford AQMA                      | The A49(T) corridor in Hereford, extending from Holmer Road in the north to Belmont Road in the south and extending east along New Market/Blue School Street and west along Eign Street as far as Barton Yard. | Shapefile           | 0          | 1   | 0    | 0   | 0       |
| 328    | 23      | LONDON BOROUGH OF<br>BEXLEY  | Bexley AQMA                        | The whole borough of Bexley.                                                                                                                                                                                   | Shapefile           | 0          | 1   | 1    | 0   | 0       |
| 331    | 24      | LONDON BOROUGH OF CAMDEN     | Camden AQMA                        | The whole borough.                                                                                                                                                                                             | Borough<br>boundary | 0          | 1   | 1    | 0   | 0       |
| 333    | 25      | LONDON BOROUGH OF<br>CROYDON | Croydon AQMA                       | The whole borough.                                                                                                                                                                                             | Borough<br>boundary | 0          | 1   | 0    | 0   | 0       |

| LA ID | AQMA ID | LOCAL AUTH                                     | TITLE                       | DESCRIPTIO                                                                                                                                                                                                                                                  | PROCESSING           | NEW REVISE | NO2 | PM10 | SO2 | BENZENE   |
|-------|---------|------------------------------------------------|-----------------------------|-------------------------------------------------------------------------------------------------------------------------------------------------------------------------------------------------------------------------------------------------------------|----------------------|------------|-----|------|-----|-----------|
|       | 7147    | 200/12_/10111                                  |                             | Jacobin Ho                                                                                                                                                                                                                                                  | 111002001110         |            |     | 1    | 002 | BENTEENTE |
|       |         | LONDON BOROUGH OF                              |                             |                                                                                                                                                                                                                                                             | Shapefile_from_      |            |     |      |     |           |
| 337   | 26      | HACKNEY                                        | Hackney AQMA                | The whole borough of Hackney                                                                                                                                                                                                                                | gla                  | 0          | 1   | 1    | 0   | 0         |
| 338   | 27      | LONDON BOROUGH OF<br>HAMMERSMITH AND<br>FULHAM | Hammersmith and Fulham AQMA | The whole borough.                                                                                                                                                                                                                                          | Shapefile            | 0          | 1   | 1    | 0   | 0         |
| 342   | 28      | LONDON BOROUGH OF<br>HILLINGDON                | Hillingdon AQMA             | The area from the southern boundary north to the border defined by, the A40 corridor from the western borough boundary, east to the intersection with the Yeading Brook north until its intersection with the Chiltern-Marylebone railway line (incomplete) | Shapefile            | 0          | 1   | 0    | 0   | 0         |
| 347   | 29      | LONDON BOROUGH OF LAMBETH                      | Lambeth AQMA                | The whole borough.                                                                                                                                                                                                                                          | Shapefile            | 0          | 1   | 0    | 0   | 0         |
| 349   | 30      | LONDON BOROUGH OF MERTON                       | Merton AQMA                 | The whole borough.                                                                                                                                                                                                                                          | Borough<br>boundary  | 0          | 1   | 1    | 0   | 0         |
| 350   | 31      | LONDON BOROUGH OF NEWHAM                       | Newham AQMA                 | Main roads within the borough.                                                                                                                                                                                                                              | Shapefile            | 0          | 1   | 1    | 0   | 0         |
| 352   | 32      | LONDON BOROUGH OF RICHMOND UPON THAMES         | Richmond AQMA               | The whole borough.                                                                                                                                                                                                                                          | Borough<br>boundary  | 0          | 1   | 1    | 0   | 0         |
| 354   | 33      | London Borough of Sutton                       | Sutton AQMA                 | A number of properties along the following roads: High St Cheam, A232, A237                                                                                                                                                                                 | Shapefile (polyline) | 0          | 0   | 1    | 0   | 0         |
| 354   | 33      | London Borough of Sutton                       | Sutton AQMA                 | A number of properties along the following roads: High St Cheam, A232, A237                                                                                                                                                                                 | Shapefile (polyline) | 0          | 1   | 1    | 0   | 0         |
| 358   | 34      | CITY OF WESTMINSTER                            | Westminster AQMA            | The whole borough.                                                                                                                                                                                                                                          | Shapefile            | 0          | 1   | 1    | 0   | 0         |
| 144   | 35      | LEICESTER CITY COUNCIL                         | Leicester AQMA              | A large section of the City Centre and along a number of radial roads and sections of the ring road.                                                                                                                                                        | Mapinfo              | 0          | 1   | 0    | 0   | 0         |
| 183   | 38      | NORTH WARWICKSHIRE BC                          | Coleshill AQMA              | The area of Coleshill bounded by Stonebridge Road, Coleshill Heath Road, the M42 Motorway, M6 Motorway and junction 4 of the M6.                                                                                                                            | Shapefile            | 0          | 1   | 0    | 0   | 0         |
| 184   | 41      | NORTH WEST<br>LEICESTERSHIRE DC                | Kegworth AQMA               | Busy trunk road fronted by residential properties.                                                                                                                                                                                                          | Mapinfo              | 0          | 1   | 0    | 0   | 0         |

| _LA_ID | AQMA_ID | LOCAL_AUTH                      | TITLE                              | DESCRIPTIO                                                                                                                                                                                                  | PROCESSING          | NEW_REVISE | NO2 | PM10 | SO2 | BENZENE |
|--------|---------|---------------------------------|------------------------------------|-------------------------------------------------------------------------------------------------------------------------------------------------------------------------------------------------------------|---------------------|------------|-----|------|-----|---------|
| 184    | 44      | NORTH WEST<br>LEICESTERSHIRE DC | M1 AQMA                            | Motorway with selected close properties.                                                                                                                                                                    | Mapinfo             | 0          | 1   | 0    | 0   | 0       |
| 193    | 45      | OXFORD CITY COUNCIL             | Oxford AQMA                        | A number of roads in the city centre and buildings with facades fronting those roads and Gloucester Green bus station.                                                                                      | Digitised           | 0          | 1   | 0    | 0   | 0       |
| 213    | 46      | ROTHERHAM MBC                   | Rotherham AQMA 1 -<br>Part1 (NO2)  | An area along the M1 between Upper Whiston (in the east) and the boundary with Sheffield City Council to the west and extending on either side to encompass Brinsworth Catcliffe.                           | Digitised           | 0          | 1   | 0    | 0   | 0       |
| 213    | 47      | ROTHERHAM MBC                   | Rotherham AQMA 1 -<br>Part 2 (NO2) | An area to the west of the M1 motorway between Meadowbank Road to the south and New Droppingwell Road to the north and extending east to West Hill Kimberworth.                                             | Digitised           | 0          | 1   | 0    | 0   | 0       |
| 215    | 48      | RUNNYMEDE BC                    | Area 1                             | An area extending 55m east and west of the centre line of the M25 between Junctions 11 and 13.                                                                                                              | Digitised           | 0          | 1   | 1    | 0   | 0       |
| 215    | 49      | RUNNYMEDE BC                    | Area 2                             | An area extending 70m east and west of the centre line of the M25 between Junction 11 and the southern boundary of the borough at New Haw/Byfleet.                                                          | Digitised           | 0          | 1   | 0    | 0   | 0       |
| 229    | 51      | SHEFFIELD CITY COUNCIL          | Sheffield Citywide AQMA            | An area covering entire eastern part of the City containing the major built up areas.                                                                                                                       | Digitised           | 0          | 1   | 0    | 0   | 0       |
| 26     | 54      | SPELTHORNE BC                   | Spelthorne AQMA                    | An area encompassing the whole borough including the majority of Staines, Shepperton, Ashford and Sunbury-on-Thames; extending from west of the M25 in the northwest to the Rriver Thames in the southeast. | Borough<br>boundary | 0          | 1   | 0    | 0   | 0       |
| 281    | 56      | THREE RIVERS DC                 | Chorley Wood NO2<br>AQMA           | Along the M25 from just south of Junction 18 to just north of where the motorway crosses the River Chess extending 74m either side of the centreline.                                                       | Shapefile           | 0          | 1   | 0    | 0   | 0       |
| 281    | 57      | THREE RIVERS DC                 | Chorleywood PM10<br>AQMA           | A slightly narrower area from just north of Junction 18, along the M25 to just north of where the motorway crosses the River Chess extending 38m either side of the centreline                              | Shapefile           | 0          | 0   | 1    | 0   | 0       |

| LA_ID | AQMA_ID      | LOCAL_AUTH             | TITLE                       | DESCRIPTIO                                                                              | PROCESSING   | NEW_REVISE | NO2 | PM10 | SO2 | BENZENE   |
|-------|--------------|------------------------|-----------------------------|-----------------------------------------------------------------------------------------|--------------|------------|-----|------|-----|-----------|
|       | 714,1117(_15 | 200/12_/10111          |                             | An area along the M25 from just west of                                                 | 111002001110 | NEW_REVIOL |     |      | 002 | DENTELINE |
|       |              |                        |                             | where Chandler's Lane crosses the M25 to                                                |              |            |     |      |     |           |
| 004   | 50           | TUDEE DIVERS DO        | Chandlers Cross NO2         | the beginning of Junction 19 of the motorway                                            | Chanafila    | 0          | 4   | 0    | 0   | 0         |
| 281   | 58           | THREE RIVERS DC        | AQMA                        | extending 74m either side of the centreline.                                            | Shapefile    | U          | 1   | U    | U   | 0         |
|       |              |                        | Objections Ones a DM40      | A all ability as a second as a site of the NOO                                          |              |            |     |      |     |           |
| 281   | 59           | THREE RIVERS DC        | Chadlers Cross PM10<br>AQMA | A slightly narrower area than that for NO2 extending 38m either side of the centreline. | Shapefile    | 0          | 0   | 1    | 0   | 0         |
| 201   | 39           | THILLE RIVERS DO       | AQIVIA                      | An area surrounding where the M25 crosses                                               | Shapenie     | 0          | 0   | '    | -   | 0         |
|       |              |                        | Kings Langley NO2           | the railway extending 74m either side of the                                            |              |            |     |      |     |           |
| 281   | 60           | THREE RIVERS DC        | AQMA                        | centreline.                                                                             | Shapefile    | 0          | 1   | 0    | 0   | 0         |
|       |              |                        |                             | An area extending 39m from the centreline                                               |              |            |     |      |     |           |
|       |              |                        |                             | along the M20 motorway between the points where it passes below New Hythe Lane,         |              |            |     |      |     |           |
|       |              |                        | Tonbridge and Malling -     | Larkfield to the west and where it crosses                                              |              |            |     |      |     |           |
| 283   | 61           | TONBRIDGE & MALLING BC | M20 AQMA                    | Hall Road, Aylesford to the east.                                                       | Shapefile    | 0          | 1   | 1    | 0   | 0         |
|       |              |                        |                             | The following roads and buildings with                                                  |              |            |     |      |     |           |
|       |              |                        |                             | facades on the roads: Haynes Road from                                                  |              |            |     |      |     |           |
|       |              |                        |                             | No.23 up to the junction with Warminster Road and Warminster Road from the              |              |            |     |      |     |           |
|       |              |                        |                             | junction with Haynes Road to the junction                                               |              |            |     |      |     |           |
| 443   | 62           | Wiltshire Council      | Westbury AQMA               | with Leigh Road.                                                                        | Shapefile    | 0          | 1   | 0    | 0   | 0         |
|       |              |                        |                             | The following roads and buildings with                                                  |              |            |     |      |     |           |
|       |              |                        | Bradford-on-Avon            | facades on the roads: Masons Lane, Market                                               |              |            |     |      |     |           |
| 443   | 63           | Wiltshire Council      | AQMA                        | Street, Silver Street, St Margaret's Street.                                            | Shapefile    | 0          | 1   | 1    | 0   | 0         |
|       |              |                        |                             | A 50m continuous strip on both sides of the                                             |              |            |     |      |     |           |
|       |              |                        |                             | M6, M62 and M56 motorway corridors, due                                                 |              |            |     |      |     |           |
|       |              |                        |                             | to potential exceedances of the annual                                                  | 5            |            |     |      |     |           |
| 295   | 64           | WARRINGTON MBC         | Warrington AQMA No.1        | nitrogen dioxide objective.  Along the M40 Motorway throughout District.                | Digitised    | 0          | 1   | 0    | 0   | 0         |
|       |              |                        |                             | Mainly 12m from kerbside. Any properties                                                |              |            |     |      |     |           |
|       |              |                        |                             | within this 12m the full plot is included. Small                                        |              |            |     |      |     |           |
| 323   | 65           | WYCOMBE DC             | Wycombe AQMA                | expansions at the M40 junctions.                                                        | Shapefile    | 0          | 1   | 0    | 0   | 0         |
|       |              |                        |                             |                                                                                         |              |            |     |      |     |           |
| 19    | 66           | BLABY DC               | AQMA 1                      | Narborough Road South and Fosse Park.                                                   | Shapefile    | 1          | 1   | 0    | 0   | 0         |
|       |              |                        |                             |                                                                                         |              |            |     |      |     |           |
| 19    | 67           | BLABY DC               | AQMA 2                      | The M1 corridor in Enderby and Narborough.                                              | Shapefile    | 1          | 1   | 0    | 0   | 0         |
|       |              |                        |                             | The M1 corridor between Thorpe Astley and                                               |              |            |     |      |     |           |
| 19    | 68           | BLABY DC               | AQMA 3                      | Kirby Muxloe.                                                                           | Shapefile    | 1          | 1   | 0    | 0   | 0         |
|       |              |                        |                             | An area covering the city centre, including                                             |              |            |     |      |     |           |
| 370   | 69           | CITY OF EDINBURGH      | Edinburgh AQMA              | the main link roads in to the city centre.                                              | Shapefile    | 0          | 1   | 0    | 0   | 0         |

| _LA_ID | AQMA_ID | LOCAL_AUTH                          | TITLE                              | DESCRIPTIO The A2 Trunk Road AQMA (NO2 & PM10)                                                                                                                                                                                                               | PROCESSING          | NEW_REVISE | NO2 | PM10 | SO2 | BENZENE |
|--------|---------|-------------------------------------|------------------------------------|--------------------------------------------------------------------------------------------------------------------------------------------------------------------------------------------------------------------------------------------------------------|---------------------|------------|-----|------|-----|---------|
| 113    | 70      | GRAVESHAM BC                        | Gravesham A2 AQMA                  | an area extending either side of the length of the A2 within the borough.                                                                                                                                                                                    | Shapefile           | 0          | 1   | 1    | 0   | 0       |
| 113    | 71      | GRAVESHAM BC                        | Northfleet Industrial<br>Area AQMA | An area encompassing the Northfleet Industrial Area in Gravesham.                                                                                                                                                                                            | Shapefile           | 0          | 0   | 1    | 0   | 0       |
| 339    | 72      | LONDON BOROUGH OF<br>HARINGEY       | Haringey AQMA                      | The whole borough.                                                                                                                                                                                                                                           | Borough<br>boundary | 0          | 1   | 1    | 0   | 0       |
| 143    | 73      | Leeds City Council                  | No.1                               | A number of residential properties near the A64(M)/A58(M) and the M621.                                                                                                                                                                                      | Shapefile           | 0          | 1   | 0    | 0   | 0       |
| 143    | 74      | Leeds City Council                  | No.2                               | Garden Village, Micklefield to the west of the A1.                                                                                                                                                                                                           | Shapefile           | 0          | 0   | 1    | 0   | 0       |
| 148    | 75      | LINCOLN CITY COUNCIL                | Lincoln AQMA                       | The area generally follows the major road network in the City Centre and arterial routes and is primarily due to road traffic emissions.                                                                                                                     | Digitised           | 0          | 1   | 0    | 0   | 0       |
| 404    | 76      | NEATH PORT TALBOT<br>COUNTY BOROUGH | Neath Port Talbot<br>AQMA          | An area covering the majority of land and properties between the Corus Steel Works and the M4 Motorway.                                                                                                                                                      | Shapefile           | 0          | 0   | 1    | 0   | 0       |
| 409    | 82      | CITY AND COUNTY OF<br>SWANSEA       | Swansea AQMA                       | An area mainly on the west bank of the Tawe River covering the Hafod district.                                                                                                                                                                               | Shapefile           | 0          | 1   | 0    | 0   | 0       |
| 282    | 86      | THURROCK BC                         | Thurrock AQMA                      | Consists of 15 separate areas, comprising several ribbons, clusters and isolated properties, which are close to the busiest roads in Thurrock. All 15 areas are declared with respect to nitrogen dioxide, four of these are also declared with (incomplete) | Shapefile           | 0          | 1   | 1    | 0   | 0       |
| 157    | 87      | MEDWAY COUNCIL                      | Chatham Centre AQMA                | Sections of Railway Street, New Road<br>Avenue and Best Street in Chatham Town<br>Centre.                                                                                                                                                                    | Shapefile           | 0          | 1   | 0    | 0   | 0       |
| 63     | 88      | CITY OF YORK                        | York AQMA                          | A number of main roads and properties in central York.                                                                                                                                                                                                       | Shapefile           | 0          | 1   | 0    | 0   | 0       |
| 80     | 89      | DONCASTER MBC                       | Market Place Area                  | Central Doncaster, alongside the A630.                                                                                                                                                                                                                       | Shapefile           | 0          | 1   | 0    | 0   | 0       |

| LA_ID | AQMA_ID | LOCAL_AUTH                          | TITLE                                                 | DESCRIPTIO                                                                                                                                                     | PROCESSING          | NEW_REVISE | NO2 | PM10 | SO2 | BENZENE |
|-------|---------|-------------------------------------|-------------------------------------------------------|----------------------------------------------------------------------------------------------------------------------------------------------------------------|---------------------|------------|-----|------|-----|---------|
| 80    | 90      | DONCASTER MBC                       | A1(M)/Warmsworth<br>Road Junction, Balby<br>Road Area | An area surrounding Junction 36 of the A1(M) and extending along the A18 eastwards into Doncaster town centre.                                                 | Shapefile           | 0          | 1   | 0    | 0   | 0       |
| 80    | 91      | DONCASTER MBC                       | Carr House Road Area                                  | Along a section of the A18 between the junctions with the A638/Bawtry Road and A638 Trafford Way.                                                              | Shapefile           | 0          | 1   | 0    | 0   | 0       |
| 334   | 95      | LONDON BOROUGH OF<br>EALING         | Ealing AQMA                                           | The whole borough.                                                                                                                                             | Shapefile           | 0          | 1   | 1    | 0   | 0       |
| 340   | 96      | LONDON BOROUGH OF<br>HARROW         | Harrow AQMA                                           | The whole borough.                                                                                                                                             | Borough<br>boundary | 0          | 1   | 1    | 0   | 0       |
| 343   | 97      | LONDON BOROUGH OF HOUNSLOW          | Hounslow AQMA                                         | An area encompassing the entire borough of Hounslow.                                                                                                           | Borough<br>boundary | 0          | 1   | 0    | 0   | 0       |
| 356   | 101     | LONDON BOROUGH OF<br>WALTHAM FOREST | Waltham Forest AQMA                                   | The whole borough.                                                                                                                                             | Borough<br>boundary | 0          | 1   | 1    | 0   | 0       |
| 357   | 102     | LONDON BOROUGH OF WANDSWORTH        | Wandsworth AQMA                                       | The whole borough.                                                                                                                                             | Borough<br>boundary | 0          | 1   | 1    | 0   | 0       |
| 443   | 104     | Wiltshire Council                   | City Centre AQMA                                      | An area encompassing the entire Salisbury<br>City Centre (amalgamating the previous 5<br>smaller AQMAs in the City Centre).                                    | Shapefile           | 0          | 1   | 0    | 0   | 0       |
| 188   | 112     | NOTTINGHAM CITY<br>COUNCIL          | No.2                                                  | A horseshoe shaped area from Broadmarsh to the bus depot and along the A6008 to Upper Parliament Street.                                                       | Shapefile           | 0          | 1   | 0    | 0   | 0       |
| 188   | 113     | NOTTINGHAM CITY<br>COUNCIL          | No.3                                                  | An area around and including the Queen's Medical Centre and the A52(T) between its junctions with the A6200 and A6005.                                         | Shapefile           | 0          | 1   | 0    | 0   | 0       |
| 38    | 114     | BROMSGROVE DC                       | Lickley End AQMA                                      | A number of residential properties surrounding the M42/A38 junction.                                                                                           | Shapefile           | 0          | 1   | 0    | 0   | 0       |
| 332   | 117     | CORPORATION OF LONDON               | City of London AQMA                                   | The whole borough.                                                                                                                                             | Borough<br>boundary | 0          | 1   | 1    | 0   | 0       |
| 101   | 118     | EREWASH BC                          | AQMA No.1                                             | Area of land encompassing five dwellings situated immediately to the east of the M1 motorway, either side of Derby Road Sandiacre to the north of junction 25. | Shapefile           | 0          | 1   | 0    | 0   | 0       |

| LA_ID | AQMA_ID | LOCAL_AUTH                    | TITLE                       | DESCRIPTIO                                                                                                                                                                                                                                                    | PROCESSING | NEW_REVISE | NO2 | PM10 | SO2 | BENZENE |
|-------|---------|-------------------------------|-----------------------------|---------------------------------------------------------------------------------------------------------------------------------------------------------------------------------------------------------------------------------------------------------------|------------|------------|-----|------|-----|---------|
| 101   | 119     | EREWASH BC                    | AQMA No.2                   | Area of land immediately to the east of the M1 motorway encompassing approximately 130 dwellings situated to the south of junction 25 in Long Eaton (note this area includes part of Derby Road, Long Eaton - the two Derby Roads are not contiguous).        | Shapefile  | 0          | 1   | 0    | 0   | 0       |
| 329   | 120     | London Borough of Brent       | Brent AQMA                  | The entire area south of the North Circular Road and all housing, schools and hospitals along the North Circular Road, Harrow Road, Bridgewater Road, Ealing Road, Watford Road, Kenton Road, Kingsbury Road, Edgware Road, Blackbird Hill, Forty Lane. Forty | Shapefile  | 1          | 1   | 1    | 0   | 0       |
| 348   | 121     | LONDON BOROUGH OF<br>LEWISHAM | Lewisham AQMA               | The Air Quality Management Areas for the Borough of Lewisham consist of four large AQMAs and a series of ribbon roads.                                                                                                                                        | Digitised  | 0          | 1   | 1    | 0   | 0       |
| 242   | 122     | SOUTH KESTEVEN DC             | No.1                        | An area of land including residential properties of Meres Road Grantham, Lincolnshire adjacent to the A1.                                                                                                                                                     | Digitised  | 0          | 1   | 1    | 0   | 0       |
| 242   | 123     | SOUTH KESTEVEN DC             | No.2                        | An area of land including residential properties along Wharf Road, Grantham, Lincolnshire.                                                                                                                                                                    | Digitised  | 0          | 1   | 0    | 0   | 0       |
| 242   | 124     | SOUTH KESTEVEN DC             | No.3                        | An area of land including residential properties of Welwyn Close, Rosemary Crescent and Denton Avenue, Grantham, Lincolnshire, adjacent to the A1.                                                                                                            | Digitised  | 0          | 1   | 0    | 0   | 0       |
| 242   | 125     | SOUTH KESTEVEN DC             | No.4                        | An area of land including Rushmore Lodge at the juction of St Paul's Street, Brazenose Lane and East Street, Stamford, Lincolnshire.                                                                                                                          | Digitised  | 0          | 1   | 0    | 0   | 0       |
| 262   | 126     | STOKE-ON-TRENT CITY COUNCIL   | Stoke AQMA                  | An area encompassing the whole city of Stoke-on-Trent.                                                                                                                                                                                                        | Shapefile  | 0          | 1   | 0    | 0   | 0       |
| 373   | 127     | CITY OF GLASGOW               | Glasgow City Centre<br>AQMA | An area encompassing Glasgow City Centre.                                                                                                                                                                                                                     | Shapefile  | 0          | 1   | 0    | 0   | 0       |
| 243   | 128     | SOUTH LAKELAND DC             | Kendal AQMA                 | An area comprising Lowther Street and fronting properties in Kendal town centre.                                                                                                                                                                              | Digitised  | 0          | 1   | 0    | 0   | 0       |

| LA_ID | AQMA_ID | LOCAL_AUTH                                    | TITLE                  | DESCRIPTIO                                                                                                                                                                                                                       | PROCESSING          | NEW_REVISE | NO2 | PM10 | SO2 | BENZENE |
|-------|---------|-----------------------------------------------|------------------------|----------------------------------------------------------------------------------------------------------------------------------------------------------------------------------------------------------------------------------|---------------------|------------|-----|------|-----|---------|
|       |         |                                               |                        | The A329 Berkshire Way, A329(M) and A3290 from the borough boundary with Bracknell Forest Borough Council up to and including the roundabout with the A4 London Road, Earley, extending 10 metres from                           |                     |            |     |      |     |         |
| 318   | 129     | WOKINGHAM DC                                  | Wokingham AQMA         | roadside. The M4 motorway within the (incomplete)                                                                                                                                                                                | Shapefile           | 0          | 1   | 0    | 0   | 0       |
| 104   | 130     | FENLAND DC                                    | Fenland SO2 AQMA       | An area in central Wisbech surrounding the HL Food site.                                                                                                                                                                         | Shapefile           | 0          | 0   | 0    | 1   | 0       |
| 104   | 131     | FENLAND DC                                    | Fenland PM10 AQMA      | An area in central Wisbech surrounding the HL Food site                                                                                                                                                                          | Shapefile           | 0          | 0   | 1    | 0   | 0       |
| 353   | 132     | LONDON BOROUGH OF<br>SOUTHWARK                | Southwark AQMA         | An area encompassing the entire northern part of the borough, extending from Rotherhithe to Walworth and Camberwell and up to the boundary on the River Thames. The area is along the A2, A200, A215 and A202 south to the A205. | Shapefile           | 0          | 1   | 1    | 0   | 0       |
| 267   | 133     | SURREY HEATH BC                               | Surrey Heath AQMA      | The strip of land from Frimley Road Camberley to Ravenswood Roundabout Camberley which embraces the M3 Motorway and the houses on both side of the motorway which border the highway.                                            | Shapefile           | 0          | 1   | 1    | 0   | 0       |
|       | 133     |                                               | Surrey neath AQMA      | the motorway which border the highway.                                                                                                                                                                                           | '                   | U          | ı   | !    | 0   | U       |
| 335   | 135     | LONDON BOROUGH OF ENFIELD                     | Enfield AQMA           | The whole borough.                                                                                                                                                                                                               | Borough<br>boundary | 0          | 1   | 1    | 0   | 0       |
| 345   | 136     | ROYAL BOROUGH OF<br>KENSINGTON AND<br>CHELSEA | Kensington and Chelsea | The whole borough.                                                                                                                                                                                                               | Borough<br>boundary | 0          | 1   | 1    | 0   | 0       |
|       |         |                                               |                        | The junction of the A427, George Street and Market Street in Lutterworth, including the boundaries of a number of nearby                                                                                                         |                     |            |     |      |     |         |
| 118   | 138     | HARBOROUGH DC                                 | Lutterworth AQMA       | properties.                                                                                                                                                                                                                      | Shapefile           | 0          | 1   | 0    | 0   | 0       |
| 327   | 139     | LONDON BOROUGH OF<br>BARNET                   | Barnet AQMA            | The whole borough.                                                                                                                                                                                                               | Borough<br>boundary | 0          | 1   | 1    | 0   | 0       |
| 336   | 140     | LONDON BOROUGH OF GREENWICH                   | Greenwich AQMA         | The whole borough.                                                                                                                                                                                                               | Borough<br>boundary | 0          | 1   | 1    | 0   | 0       |
| 355   | 141     | LONDON BOROUGH OF TOWER HAMLETS               | Tower Hamlets AQMA     | The whole borough.                                                                                                                                                                                                               | Shapefile           | 0          | 1   | 1    | 0   | 0       |
| 228   | 144     | SEVENOAKS DC                                  | AQMA No.1 (M20)        | An area following the M20 throughout the borough extending 80m either side of the motorway centreline.                                                                                                                           | MapInfo             | 0          | 1   | 0    | 0   | 0       |

| LA_ID | AQMA_ID | LOCAL AUTH                             | TITLE                     | DESCRIPTIO                                                                                                                                                                                                               | PROCESSING          | NEW REVISE | NO2 | PM10 | SO2 | BENZENE |
|-------|---------|----------------------------------------|---------------------------|--------------------------------------------------------------------------------------------------------------------------------------------------------------------------------------------------------------------------|---------------------|------------|-----|------|-----|---------|
| 228   | 145     | SEVENOAKS DC                           | AQMA No.2 (M25)           | An area following the M25 throughout the borough extending 200m either side of the motorway centreline between J5 and 6, 80m between J3 and 5 and 140m between J2 and 3.                                                 | MapInfo             | 0          | 1   | 0    | 0   | 0       |
| 228   | 146     | SEVENOAKS DC                           | AQMA No.3 (M26)           | An area following the M26 throughout the borough extending 40m either side of the motorway centreline.                                                                                                                   | MapInfo             | 0          | 1   | 0    | 0   | 0       |
| 228   | 147     | SEVENOAKS DC                           | AQMA No.4 (A20(T))        | An area following the A20(T) throughout the borough extending 40m either side of the motorway centreline.                                                                                                                | MapInfo             | 0          | 1   | 0    | 0   | 0       |
| 228   | 148     | SEVENOAKS DC                           | AQMA No. 5<br>(Riverhead) | A25/A224 junction at Riverhead extending 16m either side of the road centreline.  The length of the M25 near Walton (to a                                                                                                | MapInfo             | 0          | 1   | 1    | 0   | 0       |
| 204   | 149     | REIGATE AND BANSTEAD<br>BC             | AQMA No.1                 | distance 30m either side of the carriageway) between Junction 7 and the point to the west of Junction 8 where the motorway meets the borough boundary.                                                                   | Shapefile           | 0          | 1   | 0    | 0   | 0       |
| 204   | 150     | REIGATE AND BANSTEAD<br>BC             | AQMA No.2                 | A section of the M23 near Horley (extending 30m either side of the carriageway) between Junctions 8 and 9 where the motorway lies within the district boundary.                                                          | Shapefile           | 0          | 1   | 0    | 0   | 0       |
| 344   | 155     | LONDON BOROUGH OF ISLINGTON            | Islington AQMA            | The whole borough.                                                                                                                                                                                                       | Borough<br>boundary | 0          | 1   | 1    | 0   | 0       |
| 127   | 165     | HERTSMERE BC                           | Hertsmere AQMA No. 1      | Hertsmere No. 1: An area comprising the domestic properties 23-27 Dove Lane and caravan site off A1000 Barnet Road.  An area covering Dover Eastern Docks and                                                            | Mapinfo             | 0          | 1   | 0    | 0   | 0       |
| 81    | 167     | DOVER DC                               | Dover Docks AQMA          | incorporating residential properties in East Cliff and Athol Terrace.                                                                                                                                                    | Shapefile           | 0          | 0   | 0    | 1   | 0       |
| 249   | 168     | SOUTH SOMERSET DC                      | Yeovil AQMA               | An area comprising the whole of the built-up area of Yeovil, including the airfield, areas identified in the emerging local plan as potentially subject to development and the main road network in and around the town. | Shapefile           | 0          | 1   | 0    | 0   | 0       |
| 222   | 169     | SANDWELL MBC                           | Sandwell AQMA             | An area encompassing the whole Borough of Sandwell.                                                                                                                                                                      | Mapinfo             | 0          | 1   | 0    | 0   | 0       |
| 326   | 175     | London Borough of Barking and Dagenham | Barking and Dagenham AQMA | An area encompassing the whole borough.                                                                                                                                                                                  | Shapefile           | 1          | 1   | 1    | 0   | 0       |

| LA_ID | AQMA_ID | LOCAL_AUTH                                    | TITLE                       | DESCRIPTIO                                                                                                                                                                                                                         | PROCESSING          | NEW_REVISE | NO2 | PM10 | SO2 | BENZENE |
|-------|---------|-----------------------------------------------|-----------------------------|------------------------------------------------------------------------------------------------------------------------------------------------------------------------------------------------------------------------------------|---------------------|------------|-----|------|-----|---------|
| 77    | 176     | DERBY CITY COUNCIL                            | Derby PM10 AQMA             | An AQMA of 54 dwellings at the southern end of Victory Road, adjacent to the former QDF foundry site.                                                                                                                              | Shapefile           | 0          | 0   | 1    | 0   | 0       |
| 246   | 177     | South Oxfordshire DC                          | Henley AQMA                 | The AQMA covers the length of Duke Street including the junctions at either end.  The area of land that runs alongside the                                                                                                         | Shapefile           | 1          | 1   | 0    | 0   | 0       |
| 186   | 179     | NORTHAMPTON BC                                | Northampton AQMA<br>No.1    | southbound carriageway of the M1 motorway within the boundaries of Northampton Borough Council. The area varies in depth from between 40 and 54 metres when measured from the central reservation on the M1.                       | Shapefile           | 0          | 1   | 0    | 0   | 0       |
| 405   | 180     | NEWPORT COUNTY<br>BOROUGH                     | Glasllwch AQMA              | An area extending either side of the M4. Located south of the Junction 27 off Basseleg Road.                                                                                                                                       | Digitised           | 0          | 1   | 0    | 0   | 0       |
| 405   | 182     | NEWPORT COUNTY<br>BOROUGH                     | Shaftesbury/Crindau<br>AQMA | An area around Junction 26 of the M4 including part of Malpas Road.                                                                                                                                                                | Digitised           | 0          | 1   | 0    | 0   | 0       |
| 405   | 183     | NEWPORT COUNTY<br>BOROUGH                     | St Julians AQMA             | An area at the north end of Denbigh Street immediately adjacent to the slip road at Junction 25 of the M4.                                                                                                                         | Digitised           | 0          | 1   | 0    | 0   | 0       |
| 18    | 187     | BIRMINGHAM MBC                                | Birmingham AQMA             | The whole borough.                                                                                                                                                                                                                 | Borough<br>boundary | 0          | 1   | 1    | 0   | 0       |
| 346   | 188     | KINGSTON UPON THAMES,<br>THE ROYAL BOROUGH OF | Kingston upon Thames AQMA   | The whole borough.                                                                                                                                                                                                                 | Borough<br>boundary | 0          | 1   | 1    | 0   | 0       |
| 273   | 189     | TAUNTON DEANE BC                              | East Reach AQMA             | An area encompassing the properties and street frontage on the north side of East Reach, Taunton, between the junctions with Tancred Street and Eastbourne Road.                                                                   | Shapefile           | 0          | 1   | 0    | 0   | 0       |
| 442   | 191     | Shropshire Council                            | AQMA No.1                   | The area comprising part of Hereford Road (A49) between Sharpstones Lane and Burgs Lane, and adjacent land.                                                                                                                        | Shapefile           | 0          | 1   | 0    | 0   | 0       |
| 442   | 192     | Shropshire Council                            | AQMA No.2                   | The area comprising parts of Ditherington Road (A5191), Whitchurch Road (A5112), Sundorne Road (B5062) and Telford Way (A5112) and adjacent land.                                                                                  | Shapefile           | 0          | 1   | 0    | 0   | 0       |
| 442   | 193     | Shropshire Council                            | AQMA No.3 (amended)         | The area comprising Frankwell, part of Bridge Street and Smithfield Road Castle Gates and adjacent land, extending to encompass most of the Town Centre including High Street, Wyle Cop, English Bridge and Coleham Head gyratory. | Shapefile           | 0          | 1   | 0    | 0   | 0       |

| LA_ID | AQMA ID | LOCAL AUTH           | TITLE                                                | DESCRIPTIO                                                                                                                                                                                                          | PROCESSING | NEW REVISE | NO2 | PM10 | SO2 | BENZENE |
|-------|---------|----------------------|------------------------------------------------------|---------------------------------------------------------------------------------------------------------------------------------------------------------------------------------------------------------------------|------------|------------|-----|------|-----|---------|
| 273   | 198     | TAUNTON DEANE BC     | Henlade AQMA                                         | An area encompassing properties fronting the A358, west of the bus shelter at Henlade Crossway and extending over 100 metres further west to "Greylands".                                                           | Shapefile  | 0          | 1   | 0    | 0   | 0       |
| 293   | 199     | WALSALL MBC          | Walsall AQMA                                         | An area encompassing the whold borough (relating to both annual and hourly NO2 objectives).                                                                                                                         | MapInfo    | 0          | 1   | 0    | 0   | 0       |
| 127   | 204     | HERTSMERE BC         | Hertsmere AQMA No. 2                                 | Hertsmere No. 2: An area comprising the domestic property known as Charleston Paddocks, St Albans Road, South Mimms, Potters Bar.                                                                                   | Mapinfo    | 0          | 1   | 0    | 0   | 0       |
| 127   | 205     | HERTSMERE BC         | Hertsmere AQMA No. 3                                 | Hertsmere No. 3: An Area comprising the domestic properties 31-39 Blanche Lane, South Mimms.                                                                                                                        | Mapinfo    | 0          | 1   | 0    | 0   | 0       |
| 127   | 206     | HERTSMERE BC         | Hertsmere AQMA No. 4                                 | Hertsmere No. 1: An area comprising the domestic properties 12 Grove Place, Hartspring Lane, Aldenham and caravans numbered 1, 2, 3, 4, 7, 8, 55, 56, 57, 58, 59, 60 within Winfield Caravan site, Hartspring Lane. | Mapinfo    | 0          | 1   | 0    | 0   | 0       |
| 187   | 207     | NORWICH CITY COUNCIL | Norwich City Council<br>AQMA No.1 (St<br>Augustines) | An area encompassing properties on either side of St Augustines Street between the junction with Bakers Road/Waterloo Road to the north and Rose yard and St Augustines Church to the south.                        | Shapefile  | 0          | 1   | 0    | 0   | 0       |
| 187   | 208     | NORWICH CITY COUNCIL | Norwich City Council<br>AQMA No.2 (Grapes<br>Hill)   | An area along Grapes Hill extending west to encompass Cleveland Road, the southern half of Cow Hill, Upper St Giles and a number of properties along Wellington Lane.                                               | Shapefile  | 0          | 1   | 0    | 0   | 0       |
| 187   | 209     | NORWICH CITY COUNCIL | Norwich City Council<br>AQMA No.3 (Castle<br>AQMA)   | An area surrounding the castle, extending out to Upper King Street, Cattle Market Street, Farmers Avenue, The Bell Hotel, Arcade Street, the northern end of Gentleman's Walk, London Street and Queens Road.       | Shapefile  | 0          | 1   | 0    | 0   | 0       |
| 442   | 210     | Shropshire Council   | Oswestry AQMA                                        | The property known as Gate House situated on the junction of the A483 (between Sweeny Hall and Lllynclys Crossroads) and Albridge Lane.                                                                             | Shapefile  | 0          | 1   | 0    | 0   | 0       |

|        | 40144 ID | LOCAL AUTU                       | TITLE                                 | DECORIDE                                                                                  | PROGRAMMA  | NEW BEVIOE | NOO | DM40 | 200 | DENZENE |
|--------|----------|----------------------------------|---------------------------------------|-------------------------------------------------------------------------------------------|------------|------------|-----|------|-----|---------|
| _LA_ID | AQMA_ID  | LOCAL_AUTH                       | TITLE                                 | DESCRIPTIO                                                                                | PROCESSING | NEW_REVISE | NO2 | PM10 | SO2 | BENZENE |
|        |          |                                  |                                       |                                                                                           |            |            |     |      |     |         |
|        |          |                                  |                                       | An area encompassing the whole of the City                                                |            |            |     |      |     |         |
| 149    | 211      | Liverpool City Council           | Liverpool City AQMA                   | of Liverpool.  A short section of Welch Gate from the                                     | Shapefile  | 1          | 1   | 0    | 0   | 0       |
|        |          |                                  |                                       | junction with Dog Lane running southwest to                                               |            |            |     |      |     |         |
| 325    | 214      | WYRE FOREST DC                   | Welch Gate AQMA                       | northeast to a point level with number 84 Welch Gate.                                     | Digitised  | 0          | 1   | 0    | 0   | 0       |
|        |          |                                  |                                       | An area of Wales, Rotherham encompassing a small number of properties on either side      |            |            |     |      |     |         |
|        |          |                                  | Rotherham AQMA 1 -                    | of the M1 where the B6059, School Road                                                    |            |            |     |      |     |         |
| 213    | 218      | ROTHERHAM MBC                    | Part 3 (NO2)                          | crosses the motorway.                                                                     | Digitised  | 0          | 1   | 0    | 0   | 0       |
|        |          |                                  |                                       |                                                                                           |            |            |     |      |     |         |
|        |          |                                  |                                       | An area of housing in Brampton Bierlow encompassed by Pontefract Road, Milking            |            |            |     |      |     |         |
|        |          |                                  | Rotherham AQMA 2                      | Lane and the parish boundary running along                                                |            |            |     |      |     |         |
| 213    | 219      | ROTHERHAM MBC                    | (SO2)                                 | Knoll Beck.                                                                               | Digitised  | 0          | 0   | 0    | 1   | 0       |
|        |          |                                  |                                       | An area surrounded by the town centre one                                                 |            |            |     |      |     |         |
| 314    | 220      | WINCHESTER CITY COUNCIL          | Winchester Town Centre<br>AQMA        | way system and the town centre end of the major roads feeding into it.                    | Digitised  | 0          | 1   | 1    | 0   | 0       |
| 314    | 220      | COUNCIL                          | AQIVIA                                | The properties to the east side of Railway                                                | Digitised  | 0          | 1   | '    | 0   | U       |
|        |          |                                  |                                       | Road between the junctions Blackfriars<br>Road/Street and Stanley Street, and the         |            |            |     |      |     |         |
|        |          |                                  |                                       | properties to the west side between                                                       |            |            |     |      |     |         |
| 138    | 221      | KING'S LYNN & WEST<br>NORFOLK BC | Railway Road AQMA                     | Blackfriars Street and up to (but not including) number 26a.                              | Digitised  | 0          | 1   | 0    | 0   | 0       |
| 100    | 221      | HOR GERBO                        | raiway roda riginir                   | 24 dwellings in the vicinity of the M1                                                    | Digitioca  | Ŭ          |     |      |     |         |
| 150    | 222      | LUTON BOROUGH COUNCIL            | Luton AQMA No.1                       | motorway.                                                                                 | Shapefile  | 0          | 1   | 0    | 0   | 0       |
|        |          |                                  |                                       | An area encompassing properties between the junction of the A259 (Bexhill Road) and       |            |            |     |      |     |         |
|        |          |                                  |                                       | Harley Shute Road, and number 576 Bexhill                                                 |            |            |     |      |     |         |
| 123    | 223      | HASTINGS BC                      | Hastings Borough<br>Council AQMA No.1 | Road on its northern side, and numbers 211 to 585 Bexhill Road on its southern side.      | Dxf file   | 0          | 0   | 1    | 0   | 0       |
| .20    |          |                                  | 230.00.7.00.70.7                      |                                                                                           | =74.110    | , ,        | , , | ·    |     |         |
|        |          |                                  |                                       | An area incorporating properties either side of Burnham Street in Fenton, along with part |            |            |     |      |     |         |
| 000    | 004      | STOKE-ON-TRENT CITY              | Fenton (Burnham                       | of Brocksford street including the grounds of                                             | Chanafila  |            | 0   |      |     | 0       |
| 262    | 224      | COUNCIL                          | Street) AQMA                          | Queen's County Primary School.                                                            | Shapefile  | 0          | 0   | 1    | 0   | 0       |
| 292    | 225      | WAKEFIELD CITY MBC               | Wakefield AQMA No.1                   | An area along the entire M1 motorway within the Metropolitan District of Wakefield.       | MapInfo    | 0          | 1   | 0    | 0   | 0       |

| 292   | 226 | WAKEFIELD CITY MBC             | Wakefield AQMA No.2      | DESCRIPTIO  An area encompassing an area along the A1(T) between J33 of the M62 and Wentbridge.                                                        | PROCESSING  MapInfo | NEW_REVISE<br>0 | <b>NO2</b> | <b>PM10</b><br>0 | <b>SO2</b> | <b>BENZENE</b> 0 |
|-------|-----|--------------------------------|--------------------------|--------------------------------------------------------------------------------------------------------------------------------------------------------|---------------------|-----------------|------------|------------------|------------|------------------|
| _ 351 | 227 | LONDON BOROUGH OF<br>REDBRIDGE | Redbridge AQMA           | The whole borough.                                                                                                                                     | Borough<br>boundary | 0               | 1          | 1                | 0          | 0                |
| 204   | 228 | REIGATE AND BANSTEAD<br>BC     | AQMA No.3                | An area of the southwest quadrant of Horley near to Gatwick airport.                                                                                   | Shapefile           | 0               | 1          | 0                | 0          | 0                |
| 394   | 229 | CARDIFF COUNTY COUNCIL         | St Mary Street AQMA      | An area encompassing St Mary Street,<br>Cardiff and properties on either side of the<br>road.                                                          | Dxf file            | 0               | 1          | 0                | 0          | 0                |
| 142   | 230 | LANCASTER CITY COUNCIL         | City of Lancaster AQMA   | An area encompassing the city centre gyratory system, extending 20m from the roadside (and including any property partially encompassed by this area). | Shapefile           | 0               | 1          | 0                | 0          | 0                |
| 39    | 231 | BROXBOURNE BC                  | Broxbourne AQMA No.<br>2 | Properties nos. 33 to 55 Teresa Gardens, Waltham Cross.                                                                                                | Mapinfo             | 0               | 1          | 0                | 0          | 0                |
| 39    | 232 | BROXBOURNE BC                  | Broxbourne AQMA No.      | An area incorporating Tile Kiln Cottage on Burntfarm Ride, just north of the M25.                                                                      | Mapinfo             | 0               | 1          | 0                | 0          | 0                |
| 157   | 233 | MEDWAY COUNCIL                 | Cuxton Road AQMA         | Cuxton Road between the junctions with Hawthorn Road and London Road.                                                                                  | Shapefile           | 0               | 1          | 0                | 0          | 0                |
| 157   | 234 | MEDWAY COUNCIL                 | Frindsbury Road AQMA     | Frindsbury Road between the junctions with Godington Road and Bill Street Road.                                                                        | Shapefile           | 0               | 1          | 0                | 0          | 0                |
| 157   | 235 | MEDWAY COUNCIL                 | Maidstone Road AQMA      | A length of Maidstone Road in Chatham between Greenway and the Asda store traffic lights.                                                              | Shapefile           | 0               | 1          | 0                | 0          | 0                |
| 157   | 236 | MEDWAY COUNCIL                 | Rochester Centre<br>AQMA | Star Hill and sections of New Road and Corporation Street in Rochester.                                                                                | Shapefile           | 0               | 1          | 0                | 0          | 0                |
| 157   | 237 | MEDWAY COUNCIL                 | Strood Centre AQMA:      | High Street, Strood from the junction with London Road and Cuxton Road up to and including the junction with the north-western end of Commercial Road. | Shapefile           | 0               | 1          | 0                | 0          | 0                |

|        | 4044 15 | LOCAL AUTU             | TITLE              | DECODITE                                                                                   | PROGRAMMA  | NEW BENIOE | Noo | DM40 | 200 | DENZENE |
|--------|---------|------------------------|--------------------|--------------------------------------------------------------------------------------------|------------|------------|-----|------|-----|---------|
| _LA_ID | AQMA_ID | LOCAL_AUTH             | TITLE              | DESCRIPTIO                                                                                 | PROCESSING | NEW_REVISE | NO2 | PM10 | SO2 | BENZENE |
|        |         |                        | AQMA No.1b (City   | An area encompassing the previous AQMAs                                                    |            |            |     |      |     |         |
| 169    | 238     | Newcastle City Council | Centre)            | 1-3 covering Newcastle City Centre                                                         | Shapefile  | 0          | 1   | 0    | 0   | 0       |
| '      |         |                        |                    | An area encompassing the M1 / Westlink                                                     |            |            |     |      |     |         |
|        |         |                        |                    | corridor from the Belfast City boundary at Sir<br>Thomas and Lady Dixon Park to the end of |            |            |     |      |     |         |
|        |         |                        |                    | the Westlink at the junction with Great                                                    |            |            |     |      |     |         |
|        |         |                        |                    | GeorgeÆs Street and York Street including                                                  |            |            |     |      |     |         |
| 419    | 239     | BELFAST CITY           | Belfast AQMA No.1  | StockmanÆs Lane and Kennedy Way.                                                           | Shapefile  | 0          | 1   | 1    | 0   | 0       |
|        |         |                        |                    | Cromac Street to the junction with East<br>Bridge Street and then from East Bridge         |            |            |     |      |     |         |
|        |         |                        |                    | Street to the junction with the Ravenhill and                                              |            |            |     |      |     |         |
| 419    | 240     | BELFAST CITY           | Belfast AQMA No.2  | Albertbridge Roads and Short Strand.                                                       | Shapefile  | 0          | 1   | 0    | 0   | 0       |
|        |         |                        |                    | The Upper Newtownards Road from the                                                        |            |            |     |      |     |         |
|        |         |                        |                    | North Road junction to the Belfast City boundary at the Ulster Hospital incorporating      |            |            |     |      |     |         |
|        |         |                        |                    | the Knock Road to the City boundary at                                                     |            |            |     |      |     |         |
|        |         |                        |                    | Laburnum Playing Fields and Hawthornden                                                    |            | _          | _   | _    | _   | _       |
| 419    | 241     | BELFAST CITY           | Belfast AQMA No.3  | Way. The Ormeau Road from the junction with                                                | Shapefile  | 0          | 1   | 0    | 0   | 0       |
|        |         |                        |                    | Donegall Pass to the Belfast City boundary                                                 |            |            |     |      |     |         |
| 419    | 242     | BELFAST CITY           | Belfast AQMA No.4  | at Galwally.                                                                               | Shapefile  | 0          | 1   | 0    | 0   | 0       |
|        |         |                        |                    |                                                                                            |            |            |     |      |     |         |
|        |         |                        |                    |                                                                                            |            |            |     |      |     |         |
|        |         |                        |                    | An area encompassing most of Strabane                                                      |            |            |     |      |     |         |
| 438    | 243     | STRABANE               | Strabane AQMA      | south of Railway Street/Newtown Street.                                                    | Digitsed   | 0          | 0   | 1    | 0   | 0       |
|        |         |                        |                    | An area encompassing the majority of                                                       |            |            |     |      |     |         |
|        |         |                        |                    | Newtonstewart south/west of the river Sturle and extending east to (but not including)     |            |            |     |      |     |         |
| 438    | 244     | STRABANE               | Newtonstewart AQMA | Newtonstewart Model Primary School.                                                        | Digitised  | 0          | 0   | 1    | 0   | 0       |
| -      |         |                        |                    | An area encompassing the majority of                                                       |            |            |     |      |     |         |
|        |         |                        |                    | Castlederg north of William Street. The area                                               |            |            |     |      |     |         |
|        |         |                        |                    | extends east to encompass Derg Valley Hospital and the leisure centre, and west to         |            |            |     |      |     |         |
|        |         |                        |                    | include the playing fields (but not the                                                    |            |            |     |      |     |         |
| 438    | 245     | STRABANE               | Castlederg AQMA    | buildings) of St Eugene's Secondary School.                                                | Digitsed   | 0          | 0   | 1    | 0   | 0       |
|        |         |                        |                    |                                                                                            |            |            |     |      |     |         |
|        |         |                        |                    |                                                                                            |            |            |     | 1    |     |         |
| 161    | 246     | MID DEVON DC           | Crediton AQMA      | The majority of the built up area of Crediton.                                             | Shapefile  | 0          | 1   | 1    | 0   | 0       |
|        |         |                        |                    | An area comprising the M4, M25 and M40                                                     |            |            |     |      |     |         |
| 235    | 247     | SOUTH BUCKS DC         | South Bucks AQMA   | and adjacent land.                                                                         | Shapefile  | 0          | 1   | 0    | 0   | 0       |

| LA_ID | AQMA ID   | LOCAL AUTH      | TITLE                           | DESCRIPTIO                                                                                                                                                                                                                          | PROCESSING | NEW REVISE | NO2 | PM10    | SO2 | BENZENE                                                                                                                                                                                                                                                                                                                                                                                                                                                                                                                                                                                                                                                                                                                                                                                                                                                                                                                                                                                                                                                                                                                                                                                                                                                                                                                                                                                                                                                                                                                                                                                                                                                                                                                                                                                                                                                                                                                                                                                                                                                                                                                        |
|-------|-----------|-----------------|---------------------------------|-------------------------------------------------------------------------------------------------------------------------------------------------------------------------------------------------------------------------------------|------------|------------|-----|---------|-----|--------------------------------------------------------------------------------------------------------------------------------------------------------------------------------------------------------------------------------------------------------------------------------------------------------------------------------------------------------------------------------------------------------------------------------------------------------------------------------------------------------------------------------------------------------------------------------------------------------------------------------------------------------------------------------------------------------------------------------------------------------------------------------------------------------------------------------------------------------------------------------------------------------------------------------------------------------------------------------------------------------------------------------------------------------------------------------------------------------------------------------------------------------------------------------------------------------------------------------------------------------------------------------------------------------------------------------------------------------------------------------------------------------------------------------------------------------------------------------------------------------------------------------------------------------------------------------------------------------------------------------------------------------------------------------------------------------------------------------------------------------------------------------------------------------------------------------------------------------------------------------------------------------------------------------------------------------------------------------------------------------------------------------------------------------------------------------------------------------------------------------|
| LA_ID | AQIIIA_ID | LOCAL_AOTTI     | IIIEE                           | An area following the A20 from York St                                                                                                                                                                                              | TROCESSING | NEW_KEVISE | NOZ | 1 10110 | 302 | DLINZLINL                                                                                                                                                                                                                                                                                                                                                                                                                                                                                                                                                                                                                                                                                                                                                                                                                                                                                                                                                                                                                                                                                                                                                                                                                                                                                                                                                                                                                                                                                                                                                                                                                                                                                                                                                                                                                                                                                                                                                                                                                                                                                                                      |
|       |           |                 |                                 | roundabout at the western end to a point                                                                                                                                                                                            |            |            |     |         |     |                                                                                                                                                                                                                                                                                                                                                                                                                                                                                                                                                                                                                                                                                                                                                                                                                                                                                                                                                                                                                                                                                                                                                                                                                                                                                                                                                                                                                                                                                                                                                                                                                                                                                                                                                                                                                                                                                                                                                                                                                                                                                                                                |
| 81    | 248       | Dover DC        | A20 AQMA                        | c.140m from the Eastern Docks in Dover.                                                                                                                                                                                             | Shapefile  | 0          | 1   | 0       | 0   | 0                                                                                                                                                                                                                                                                                                                                                                                                                                                                                                                                                                                                                                                                                                                                                                                                                                                                                                                                                                                                                                                                                                                                                                                                                                                                                                                                                                                                                                                                                                                                                                                                                                                                                                                                                                                                                                                                                                                                                                                                                                                                                                                              |
| 223   | 251       | SCARBOROUGH BC  | Scarborough AQMA                | The majority of the village of Staithes.                                                                                                                                                                                            | Shapefile  | 0          | 0   | 1       | 1   | 0                                                                                                                                                                                                                                                                                                                                                                                                                                                                                                                                                                                                                                                                                                                                                                                                                                                                                                                                                                                                                                                                                                                                                                                                                                                                                                                                                                                                                                                                                                                                                                                                                                                                                                                                                                                                                                                                                                                                                                                                                                                                                                                              |
| 413   | 252       | ANTRIM          | Antrim AQMA                     | An area incorporating dwellings in the Greystone and Ballycaigy/Glenburn estates.                                                                                                                                                   | Digitised  | 0          | 0   | 0       | 1   | 0                                                                                                                                                                                                                                                                                                                                                                                                                                                                                                                                                                                                                                                                                                                                                                                                                                                                                                                                                                                                                                                                                                                                                                                                                                                                                                                                                                                                                                                                                                                                                                                                                                                                                                                                                                                                                                                                                                                                                                                                                                                                                                                              |
| 35    | 254       | Brighton & Hove | Brighton AQMA                   | An area encompassing much of S central Brighton and Hove, bounded to the S by the seafront, to the W by Adur DC boundary, and to the N by A270.                                                                                     | PDF        | 0          | 1   | 0       | 0   | 0                                                                                                                                                                                                                                                                                                                                                                                                                                                                                                                                                                                                                                                                                                                                                                                                                                                                                                                                                                                                                                                                                                                                                                                                                                                                                                                                                                                                                                                                                                                                                                                                                                                                                                                                                                                                                                                                                                                                                                                                                                                                                                                              |
|       |           | 2.13.10.10.10   |                                 | Dwellings in the Ballykeel 1, Ballykeel 2,<br>Chichester Park Central, Chichester Park<br>East and Chichester Park West estates<br>together with certain houses on Crebilly<br>Road, Larne Road, Meadowvale, Moat                   |            |            | ,   |         |     | , and the second |
| 416   | 255       | BALLYMENA       | Ballykeel AQMA                  | Road, River View and Knockeen Crescent.                                                                                                                                                                                             | Digitised  | 0          | 0   | 1       | 0   | 0                                                                                                                                                                                                                                                                                                                                                                                                                                                                                                                                                                                                                                                                                                                                                                                                                                                                                                                                                                                                                                                                                                                                                                                                                                                                                                                                                                                                                                                                                                                                                                                                                                                                                                                                                                                                                                                                                                                                                                                                                                                                                                                              |
| 416   | 256       | BALLYMENA       | Dunclag AQMA                    | Dwellings in the Dunclag Gardens, Dunclag Park, Dunvale and Millfield estates together with certain houses within Blacksgrove, Cushendall Road, Doury Road, Garvey Wood, Grove Road, Johnstone Close, Moorland Close and Parklands. | Digitised  | 0          | 0   | 1       | 0   | 0                                                                                                                                                                                                                                                                                                                                                                                                                                                                                                                                                                                                                                                                                                                                                                                                                                                                                                                                                                                                                                                                                                                                                                                                                                                                                                                                                                                                                                                                                                                                                                                                                                                                                                                                                                                                                                                                                                                                                                                                                                                                                                                              |
| 213   | 257       | ROTHERHAM MBC   | Fitzwilliam Road (NO2)<br>AQMA  | An area encompassing properties along the Fitzwilliam Road, Rotherham between the St Ann's roundabout and the Mushroom roundabout.                                                                                                  | Digitised  | 0          | 1   | 0       | 0   | 0                                                                                                                                                                                                                                                                                                                                                                                                                                                                                                                                                                                                                                                                                                                                                                                                                                                                                                                                                                                                                                                                                                                                                                                                                                                                                                                                                                                                                                                                                                                                                                                                                                                                                                                                                                                                                                                                                                                                                                                                                                                                                                                              |
| 213   | 258       | ROTHERHAM MBC   | Wellgate (NO2) AQMA             | An area along Wellgate, Rotherham between Clifton Bank and Hare Road (extending northeast/southwest as far as Clifton Lane and Warwick Street).                                                                                     | Digitised  | 0          | 1   | 0       | 0   | 0                                                                                                                                                                                                                                                                                                                                                                                                                                                                                                                                                                                                                                                                                                                                                                                                                                                                                                                                                                                                                                                                                                                                                                                                                                                                                                                                                                                                                                                                                                                                                                                                                                                                                                                                                                                                                                                                                                                                                                                                                                                                                                                              |
| 213   | 259       | ROTHERHAM MBC   | Wortley Road (NO2)<br>AQMA      | An area encompassing the Wortley Road and surrounding properties between it's junction with the Old Wortley Road and the roundabout with Wilton Gardens.                                                                            | Digitised  | 0          | 1   | 0       | 0   | 0                                                                                                                                                                                                                                                                                                                                                                                                                                                                                                                                                                                                                                                                                                                                                                                                                                                                                                                                                                                                                                                                                                                                                                                                                                                                                                                                                                                                                                                                                                                                                                                                                                                                                                                                                                                                                                                                                                                                                                                                                                                                                                                              |
| 213   | 260       | ROTHERHAM MBC   | Fitzwilliam Road (PM10)<br>AQMA | An area along Fitzwilliam Road bounded by St Leonard's Road to the south, Milton Road/Cottenham Road to the East and Hatherley Road to the North.                                                                                   | Digitised  | 0          | 0   | 1       | 0   | 0                                                                                                                                                                                                                                                                                                                                                                                                                                                                                                                                                                                                                                                                                                                                                                                                                                                                                                                                                                                                                                                                                                                                                                                                                                                                                                                                                                                                                                                                                                                                                                                                                                                                                                                                                                                                                                                                                                                                                                                                                                                                                                                              |

|        | AOMA ID | LOCAL AUTH              | TITLE                           | DESCRIPTIO                                                                               | DDOCESSING | NEW DEVICE | NOO      | DM40 | 500 | DENZENE |
|--------|---------|-------------------------|---------------------------------|------------------------------------------------------------------------------------------|------------|------------|----------|------|-----|---------|
| _LA_ID | AQMA_ID | LOCAL_AUTH              | TITLE                           | DESCRIPTIO  An area extending 51m either side of the                                     | PROCESSING | NEW_REVISE | NO2      | PM10 | SO2 | BENZENE |
|        |         |                         |                                 | motorway centreline along the M3 between                                                 |            |            |          |      |     |         |
| 217    | 261     | RUSHMOOR BC             | Rushmoor M3 AQMA                | Junction 4 and 4a.                                                                       | Shapefile  | 0          | 1        | 0    | 0   | 0       |
|        |         |                         |                                 | The area comprising of odd numbers 1-7 London Road and even numbers 2-38                 |            |            |          |      |     |         |
| 254    | 262     | ST. ALBANS CITY COUNCIL | St Albans AQMA No. 1            | London Road, St Albans.                                                                  | Shapefile  | 0          | 1        | 0    | 0   | 0       |
|        |         |                         | Wolverhampton Air               |                                                                                          |            |            |          |      |     |         |
| 319    | 264     | WOLVERHAMPTON MBC       | Quality Management<br>Area 2005 | The City of Welverhampton                                                                | Shapefile  | 0          | 1        | 1    | 0   | 0       |
| 319    | 204     | WOLVERHAWFTON WIBC      | Alea 2005                       | The City of Wolverhampton.  The AQMA encompasses an area extending                       | Snapenie   | U          | <u>'</u> | 1    | 0   | 0       |
|        |         |                         |                                 | 30m to either side of the A335 from the                                                  |            |            |          |      |     |         |
|        |         |                         | E                               | junction of Leigh Road and Bournemouth                                                   |            |            |          |      |     |         |
| 95     | 265     | EASTLEIGH BC            | Eastleigh AQMA No.1 (A335)      | Road to Wide Lane (north of the roundabout with the M27 spur).                           | Shapefile  | 0          | 1        | 0    | 0   | 0       |
|        | 200     | EAGTEEIGITBO            | (A000)                          | The AQMA incorporates Dunstable Town                                                     | Опареше    | 0          | '        | 0    |     |         |
|        |         |                         |                                 | Centre, the A505 (from the town centre to                                                |            |            |          |      |     |         |
|        |         |                         |                                 | the junction of Poynters/Road/Dunstable                                                  |            |            |          |      |     |         |
|        |         |                         | South Bedfordshire              | Road), the A5 (from Union St to Borough Road), and the B489 - West St from the           |            |            |          |      |     |         |
| 444    | 266     | Central Bedfordshire    | AQMA                            | town centre to St Marys Gate.                                                            | Dxf file   | 0          | 1        | 0    | 0   | 0       |
|        |         |                         |                                 | The area covers the whole urban area of                                                  |            | Ţ.         |          |      |     |         |
|        |         |                         |                                 | Rugby bounded by the southern boundary                                                   |            |            |          |      |     |         |
|        |         |                         |                                 | with Daventry District Council, A5, M6, minor roads to the west of Long Lawford, A45 and |            |            |          |      |     |         |
| 214    | 267     | RUGBY BC                | Rugby AQMA (NO2)                | M45.                                                                                     | Shapefile  | 0          | 1        | 0    | 0   | 0       |
|        |         |                         | 1 (102)                         |                                                                                          | G.10p00    |            | ·        |      |     |         |
|        |         |                         |                                 |                                                                                          |            |            |          |      |     |         |
|        |         |                         |                                 | The AQMA comprises parts of Nags Head                                                    |            |            |          |      |     |         |
| 33     | 268     | BRENTWOOD BC            | Brentwood AQMA No.1             | Lane, Brentwood and the M25.                                                             | Shapefile  | 0          | 1        | 0    | 0   | 0       |
|        |         |                         |                                 | ,                                                                                        | '          |            |          |      |     |         |
|        |         |                         |                                 |                                                                                          |            |            |          |      |     |         |
|        |         |                         |                                 |                                                                                          |            |            |          |      |     |         |
|        |         |                         |                                 | The AQMA comprises parts of Brook Street,                                                |            |            |          |      |     |         |
| 33     | 269     | BRENTWOOD BC            | Brentwood AQMA No.2             | Brentwood and the A12.                                                                   | Shapefile  | 0          | 1        | 0    | 0   | 0       |
|        |         |                         |                                 | The AQMA comprises parts of Greenshaw                                                    |            |            |          |      |     |         |
| 33     | 270     | BRENTWOOD BC            | Brentwood AQMA No.3             | and Porters Close, Brentwood and the A12.                                                | Shapefile  | 0          | 1        | 0    | 0   | 0       |
| -      |         |                         |                                 | The AQMA comprises parts of Warescot                                                     |            |            |          |      |     |         |
| 22     | 271     | RPENTWOOD PC            | Brentwood AQMA No.4             | Road, Hurstwood Avenue and Ongar Road,                                                   | Shapofila  | 0          | 1        | 0    | 0   | 0       |
| 33     | 211     | BRENTWOOD BC            | DIEHWOOD AQIVIA NO.4            | Brentwood and the A12.  The AQMA comprises parts of Roman Road                           | Shapefile  | U          | I        | U    | U   | U       |
|        |         |                         |                                 | and Burnthouse Lane, Mountnessing and                                                    |            |            |          |      |     |         |
| 33     | 272     | BRENTWOOD BC            | Brentwood AQMA No.5             | the A12.                                                                                 | Shapefile  | 0          | 1        | 0    | 0   | 0       |

| LA_ID | AQMA_ID   | LOCAL AUTH                            | TITLE                         | DESCRIPTIO                                                                              | PROCESSING  | NEW REVISE | NO2 | PM10    | SO2 | BENZENE |
|-------|-----------|---------------------------------------|-------------------------------|-----------------------------------------------------------------------------------------|-------------|------------|-----|---------|-----|---------|
|       | AGIIIA_IB | EGGAE_AGTT                            | 11122                         | BESONI NO                                                                               | TROCESONO   | NEW_KEVIOL | NOL | 1 11110 | 002 | DENZEN  |
|       |           |                                       |                               |                                                                                         |             |            |     |         |     |         |
|       |           |                                       |                               | The AQMA comprises parts of Fryerning                                                   |             |            |     |         |     |         |
| 33    | 273       | BRENTWOOD BC                          | Brentwood AQMA No.6           | Lane, Pemberton Avenue and Trimble Close, Ingatestone and the A12.                      | Shapefile   | 0          | 1   | 0       | 0   | 0       |
|       |           |                                       |                               | The AQMA comprises parts of Ongar Road, Ingrave Road, High Street and Shenfield         |             |            |     |         |     |         |
|       |           |                                       |                               | Road, Brentwood in proximity to Wilson's                                                |             |            |     |         |     |         |
| 33    | 274       | BRENTWOOD BC                          | Brentwood AQMA No.7           | Corner (the junction of the A128 and A1203).  An area from Bargate roundabout extending | Shapefile   | 0          | 1   | 0       | 0   | 0       |
|       |           |                                       |                               | east in to the top part of Spilsby Road and                                             |             |            |     |         |     |         |
| 27    | 275       | BOSTON BC                             | Bargate Bridge AQMA           | incorporating the junctions of Freiston Road and Willoughby Road, Boston.               | Shapefile   | 0          | 1   | 0       | 0   | 0       |
|       | 213       | BOSTON BC                             | Bargate Bridge AQIVIA         | An enlarged area covering part of                                                       | Snapenie    | 0          | 1   | 0       | U   | U       |
|       |           |                                       |                               | Maidenhead Town Centre, extending northwest to where Norfolk Road meets                 |             |            |     |         |     |         |
|       |           |                                       |                               | Craufurd Rise and the railway line,                                                     |             |            |     |         |     |         |
|       |           |                                       |                               | southwest to Kingswood Court and                                                        |             |            |     |         |     |         |
| 315   | 276       | Royal Borough of Windsor & Maidenhead | Maidenhead AQMA               | Rushington Avenue, southeast to Oldacres and Guards Club Road, and northeast to         | Shapefile   | 1          | 1   | 0       | 0   | 0       |
|       |           |                                       |                               | The AQMA covers an enlarged area                                                        |             |            |     |         |     |         |
|       |           |                                       |                               | encompassing parts of Windsor Town<br>Centre, from Oak Lane/Dedworth Road in            |             |            |     |         |     |         |
|       |           |                                       |                               | the west, Althlone Square/Clarence                                                      |             |            |     |         |     |         |
|       |           | Royal Borough of Windsor &            |                               | Road/Bexley Road to the east, Imperial Road to the south, and Clewer Court Road         |             |            |     |         |     |         |
| 315   | 277       | Maidenhead                            | Windsor AQMA                  | and Stovell Road to the north.                                                          | Shapefile   | 1          | 1   | 0       | 0   | 0       |
|       |           |                                       |                               | An area encompassing Pound Street and the junction of Whitburn Street and Salop         |             |            |     |         |     |         |
| 442   | 278       | Shropshire Council                    | Bridgnorth AQMA               | Street.                                                                                 | Shapefile   | 0          | 1   | 0       | 0   | 0       |
|       |           |                                       |                               | An area incorporating Horse Fair, High                                                  |             |            |     |         |     |         |
| 309   | 279       | WEST OXFORDSHIRE DC                   | Chipping Norton AQMA          | Street, Market Place (A44) and part of West Street in Chipping Norton, Oxfordshire.     | Shapefile   | 0          | 1   | 0       | 0   | 0       |
|       |           |                                       |                               | An area incorporating Bridge Street, Witney                                             |             |            |     |         |     |         |
| 309   | 280       | WEST OXFORDSHIRE DC                   | Witney AQMA                   | and the junctions with New Yatt Road,<br>Newland, Mill Street and High Street.          | Shapefile   | 0          | 1   | 0       | 0   | 0       |
|       |           |                                       |                               | An area encompassing properties adjacent                                                |             |            |     |         |     |         |
| 445   | 281       | Cheshire East                         | Congleton AQMA No.1 (Cranage) | to a stretch of the M6 motorway between Junctions 18 and 19                             | Shapefile   | 0          | 1   | 0       | 0   | 0       |
|       |           |                                       | Congleton AQMA No.2           | An area encompassing properties adjacent                                                |             |            |     |         |     |         |
| 445   | 282       | Cheshire East                         | (West Road, Congleton)        | to stretch of the A34 West Road, Congleton                                              | Shapefile   | 0          | 1   | 0       | 0   | 0       |
| 4.45  | 004       | Objective Feet                        | Congleton AQMA No.4           | An area encompassing properties adjacent                                                | Oh a sa Cha |            |     |         |     | 0       |
| 445   | 284       | Cheshire East                         | (The A34 and A54)             | to stretches of the A34 and A54                                                         | Shapefile   | 0          | 1   | 0       | 0   | 0       |

|        | 40144 ID | LOCAL AUTU                | TIT. 5                                           | DEGODIDA                                                                             | PD 00500M0   | NEW BEVIOE | Noo      | DM40 | 200 | DENZENE |
|--------|----------|---------------------------|--------------------------------------------------|--------------------------------------------------------------------------------------|--------------|------------|----------|------|-----|---------|
| _LA_ID | AQMA_ID  | LOCAL_AUTH                | TITLE                                            | DESCRIPTIO                                                                           | PROCESSING   | NEW_REVISE | NO2      | PM10 | SO2 | BENZENE |
|        |          |                           |                                                  |                                                                                      |              |            |          |      |     |         |
|        |          |                           |                                                  | An area area area area area area area are                                            |              |            |          |      |     |         |
|        |          |                           |                                                  | An area encompassing properties either side of Wilton Road, just to the west of the  |              |            |          |      |     |         |
| 443    | 285      | Wiltshire Council         | Wilton Road AQMA                                 | roundabout with Devises Road.                                                        | Shapefile    | 0          | 1        | 0    | 0   | 0       |
|        |          |                           |                                                  | An area incorporating most of the major road                                         |              |            |          |      |     |         |
| 102    | 290      | EXETER CITY COUNCIL       | Exeter AQMA                                      | network in Exeter City Centre - including the previous 5 AQMAs and additional areas. | Mapinfo      | 0          | 1        | 0    | 0   | 0       |
|        |          |                           |                                                  | An area incorporating residential properties                                         | ,            |            |          |      |     |         |
|        |          |                           |                                                  | on Whitby Road (between Enfield Rd and<br>Cromwell Rd); Princes Road (between        |              |            |          |      |     |         |
|        |          |                           | Whitby Rd/Station Rd                             | Whitby Rd and Ashfield Rd); and Station                                              |              |            |          |      |     |         |
| 446    | 291      | Cheshire West             | AQMÁ                                             | Road, in Ellesmere Port.                                                             | Shapefile    | 0          | 1        | 0    | 0   | 0       |
|        |          |                           |                                                  |                                                                                      |              |            |          |      |     |         |
|        |          |                           |                                                  |                                                                                      |              |            |          |      |     |         |
|        |          |                           |                                                  | An area incorporating the Station                                                    |              |            |          |      |     |         |
| 283    | 292      | TONBRIDGE & MALLING BC    | Tonbridge and Malling - Ditton AQMA              | Road/London Road (A20) crossroads in the Parish of Ditton.                           | Shapefile    | 0          | 1        | 0    | 0   | 0       |
| 200    | 202      | TONDRIDGE & WINCELING DO  |                                                  |                                                                                      | опареше      | Ü          | <u>'</u> |      |     |         |
|        |          |                           | Tonbridge and Malling -<br>Tonbridge High Street | An area incorporating the High Street between Botany and the High Street/Vale        |              |            |          |      |     |         |
| 283    | 293      | TONBRIDGE & MALLING BC    | AQMA                                             | Road roundabout, Tonbridge.                                                          | Shapefile    | 0          | 1        | 0    | 0   | 0       |
|        |          |                           | Tankaldan and Mallina                            | An area incorporating the Red Hill/Tonbridge                                         |              |            |          |      |     |         |
| 283    | 294      | TONBRIDGE & MALLING BC    | Tonbridge and Malling - Wateringbury AQMA        | Road (A26) crossroads in the Parish of Wateringbury.                                 | Shapefile    | 0          | 1        | 0    | 0   | 0       |
|        |          |                           |                                                  | A number of houses along both sides of                                               | - Chapterine |            |          | -    |     |         |
| 405    | 297      | NEWPORT COUNTY<br>BOROUGH | Malnas Bood AOMA                                 | Malpas Road in the vicinity of the junction with Redland Street.                     | Digitional   | 0          | 4        | 0    | 0   | 0       |
| 405    | 291      | BOROUGH                   | Malpas Road AQMA                                 | A number of houses on the western side of                                            | Digitised    | U          | ı        | U    | U   | U       |
|        |          | NEWPORT COUNTY            |                                                  | Caerleon Road between the junctions with                                             |              |            |          | _    |     | _       |
| 405    | 298      | BOROUGH                   | Caerleon Road AQMA                               | Durham Road and York Road.  A single property adjacent to the M4                     | Digitised    | 0          | 1        | 0    | 0   | 0       |
|        |          | NEWPORT COUNTY            |                                                  | motorway just west of where Royal Oak Hill                                           |              |            |          |      |     |         |
| 405    | 299      | BOROUGH                   | Royal Oak Hill AQMA                              | crosses the motorway.                                                                | Digitised    | 0          | 1        | 0    | 0   | 0       |
|        |          |                           |                                                  |                                                                                      |              |            |          |      |     |         |
|        |          |                           |                                                  |                                                                                      |              |            |          |      |     |         |
| 40E    | 300      | NEWPORT COUNTY            | Caerleon High Street<br>AQMA                     | A number of properties along either side of                                          | Digitional   | 0          | 4        |      | 0   | 0       |
| 405    | 300      | BOROUGH                   | AQIVIA                                           | the High Street in Caerleon.                                                         | Digitised    | U          | 1        | 0    | U   | U       |

| LA_ID | AQMA_ID | LOCAL_AUTH              | TITLE                                                    | DESCRIPTIO                                                                                                                                                                                                                     | PROCESSING | NEW_REVISE | NO2 | PM10 | SO2 | BENZENE |
|-------|---------|-------------------------|----------------------------------------------------------|--------------------------------------------------------------------------------------------------------------------------------------------------------------------------------------------------------------------------------|------------|------------|-----|------|-----|---------|
| 254   | 301     | ST. ALBANS CITY COUNCIL | St Albans AQMA No. 2                                     | The area comprising of Beechtree Cottages, Hemel Hempstead Road, St Albans (adjacent to junction of M1 (J7) and M10).                                                                                                          | Shapefile  | 0          | 1   | 0    | 0   | 0       |
|       |         |                         |                                                          | An area encompassing Stonebridge Army Camp to the north and East Wretham SSSI to the west and bounded by the Norwich to London railway line to the south, and the Peddars Way long distance footpath to the                    |            |            |     | _    |     |         |
| 32    | 302     | BRECKLAND DC            | Breckland AQMA                                           | west.  An area encompassing the junction of the                                                                                                                                                                                | Digitised  | 0          | 0   | 1    | 0   | 0       |
| 113   | 303     | GRAVESHAM BC            | Gravesham A227<br>Wrotham Road/ B261<br>Old Road West AQ | A227 Wrotham Road and B261 Old Road<br>West extending south to a point just beyond<br>the Woodlands Restaurant.                                                                                                                | Shapefile  | 0          | 1   | 0    | 0   | 0       |
| 113   | 304     | GRAVESHAM BC            | Gravesham A226 One-<br>way system AQMA                   | An area incorporating the entirety of the A226 one-way system in Gravesend.                                                                                                                                                    | Shapefile  | 0          | 1   | 0    | 0   | 0       |
| 113   | 305     | GRAVESHAM BC            | Gravesham B262/B261<br>Pelham Arms Junction<br>AQMA      | An area encompassing the junction of the B262 Pelham Road, B262 Pelham Road South and the B261 Old Road West.                                                                                                                  | Shapefile  | 0          | 1   | 0    | 0   | 0       |
| 441   | 306     | Northumberland Council  | Blyth Valley AQMA                                        | An area within Blyth town centre bounded by Cypress Gardens to the west, the Quayside to Plessey Road to the southeast, and Gatacre Street to the north.                                                                       | Shapefile  | 0          | 0   | 1    | 0   | 0       |
| 127   | 307     | HERTSMERE BC            | Hertsmere AQMA No. 5                                     | An area encompassing a number of houses on the eastern side of Watling Street, either side of the junction with Barnet Road.                                                                                                   | Mapinfo    | 0          | 1   | 0    | 0   | 0       |
| 127   | 308     | HERTSMERE BC            | Hertsmere AQMA No. 6                                     | Comprising domestic dwellings within properties between numbers 133 to 167 High Street on the east side of the High Street opposite the bus station Potters Bar, identified within the area edged in red on the attached plan. | Mapinfo    | 0          | 1   | 0    | 0   | 0       |
|       | 25-     |                         |                                                          | An area extending 25m either side of both kerbs in the High Street, Lyndhurst between Lyndhurst Infant School and Forest Cottage,                                                                                              |            | _          | _   | _    |     |         |
| 167   | 309     | NEW FOREST DC           | Lyndhurst AQMA                                           | 97 High Street.  An area extending 25m either side of both kerbs along parts of Rumbridge Street, Ringwood Road, Maynard Road, Junction                                                                                        | Shapefile  | 0          | 1   | 0    | 0   | 0       |
| 167   | 310     | NEW FOREST DC           | Totton AQMA                                              | Road and Treeside Avenue.                                                                                                                                                                                                      | Shapefile  | 0          | 1   | 0    | 0   | 0       |

| _LA_ID | AQMA_ID | LOCAL_AUTH             | TITLE                    | DESCRIPTIO                                                                              | PROCESSING | NEW_REVISE | NO2 | PM10 | SO2 | BENZENE |
|--------|---------|------------------------|--------------------------|-----------------------------------------------------------------------------------------|------------|------------|-----|------|-----|---------|
|        |         |                        |                          | An area encompassing the inner ring road and all the land within it (including a buffer |            |            |     |      |     |         |
|        |         |                        |                          | zone around the ring road and its junctions                                             |            |            |     |      |     |         |
| 44     | 311     | CAMBRIDGE CITY COUNCIL | Cambridge AQMA           | with main feeder roads).                                                                | Digitised  | 0          | 1   | 0    | 0   | 0       |
|        |         |                        |                          | An area encompassing all areas and premises along Hele Road and Orchard                 |            |            |     |      |     |         |
|        |         |                        |                          | Road between the junctions with                                                         |            |            |     |      |     |         |
| 284    | 312     | TORBAY BC              | Hele Road AQMA           | Teignmouth Road and Barton Hill Road.                                                   | Mapinfo    | 0          | 1   | 0    | 0   | 0       |
|        |         |                        |                          | An area encompassing 431 premises in the                                                |            |            |     |      |     |         |
| 150    | 313     | LUTON BOROUGH COUNCIL  | Luton AQMA No.2          | vicinity of the M1 motorway either side of Junction 11.                                 | Shapefile  | 0          | 1   | 0    | 0   | 0       |
| 100    | 0.10    |                        | Edition / (QIVI) ( TVO.E | An area encompassing the A628 from                                                      | опарошо    | , i        |     |      |     | - C     |
|        |         |                        |                          | junction 37 of the M1 to Town End                                                       |            |            |     |      |     |         |
|        |         |                        |                          | roundabout, including part of Summer Lane from Town End roundabout to Wharncliffe       |            |            |     |      |     |         |
| 10     | 314     | BARNSLEY MBC           | Barnsley AQMA No.2A      | Street.                                                                                 | Mapinfo    | 0          | 1   | 0    | 0   | 0       |
|        |         |                        | ,                        |                                                                                         |            |            |     |      |     |         |
|        |         |                        |                          | An area encompassing the A628 from                                                      |            |            |     |      |     |         |
|        |         |                        |                          | junction 37 of the M1 to Dodworth Level                                                 |            |            |     |      |     |         |
| 10     | 315     | BARNSLEY MBC           | Barnsley AQMA No.2B      | Crossing.                                                                               | Mapinfo    | 0          | 1   | 0    | 0   | 0       |
|        |         |                        |                          | An area encompassing Lower Shelton,<br>Marston Moretaine, Houghton Conquest,            |            |            |     |      |     |         |
|        |         |                        |                          | Chapel End and How End likely to be                                                     |            |            |     |      |     |         |
|        |         |                        |                          | affected by emissions from Stewartby                                                    |            |            |     |      |     |         |
| 444    | 240     | Control Dodfordobino   | Mid Dada AOMA            | Brickworks (which does not lie within the                                               | Chanafila  | 0          | 0   | 0    | ١,  | 0       |
| 444    | 316     | Central Bedfordshire   | Mid Beds AQMA            | AQMA).  An area encompassing the entire Maidstone                                       | Shapefile  | 0          | 0   | 0    | 1   | 0       |
|        |         |                        |                          | conurbation including the location previously                                           |            |            |     |      |     |         |
| 152    | 317     | Maidstone BC           | Maidstone Town AQMA      | desginated as the seperate M20 AQMA                                                     | PDF        | 0          | 1   | 1    | 0   | 0       |
|        |         |                        |                          |                                                                                         |            |            |     |      |     |         |
|        |         |                        |                          | An area of South Town, Leamington Spa,                                                  |            |            |     |      |     |         |
| 296    | 318     | Warwick DC             | Leamington Spa AQMA      | centred on High St, Clemens St and Bath St An area in the centre of Warwick.            | PDF        | 0          | 1   | 0    | 0   | 0       |
|        |         |                        |                          | encompassing properties along High St. Jury                                             |            |            |     |      |     |         |
|        |         |                        |                          | St, Bowling Green St, Theatre St, Northgate,                                            |            |            |     |      |     |         |
|        |         |                        |                          | The Butts, Smith St, Church St and part of                                              |            |            |     |      |     |         |
|        |         |                        | Warwick AQMA             | Saltisford, and a number of neabry properties. For annual and hourly mean NO2           |            |            |     |      |     |         |
| 296    | 319     | Warwick DC             | (Amended 2008)           | objectives                                                                              | JPG        | 0          | 1   | 0    | 0   | 0       |
|        |         |                        |                          |                                                                                         |            |            |     |      |     |         |
|        |         |                        |                          | An area encompassing the junction of the                                                |            |            |     |      |     |         |
| 10     | 324     | BARNSLEY MBC           | Barnsley AQMA No.3       | A61 Wakefield Road and Burton Road.                                                     | Mapinfo    | 0          | 1   | 0    | 0   | 0       |

| -     |         |                                    |                                     |                                                                                                                                                                                                                                                                |            |            |     |      |     |         |
|-------|---------|------------------------------------|-------------------------------------|----------------------------------------------------------------------------------------------------------------------------------------------------------------------------------------------------------------------------------------------------------------|------------|------------|-----|------|-----|---------|
| LA_ID | AQMA_ID | LOCAL_AUTH                         | TITLE                               | DESCRIPTIO                                                                                                                                                                                                                                                     | PROCESSING | NEW_REVISE | NO2 | PM10 | SO2 | BENZENE |
| 139   | 325     | KINGSTON-UPON-HULL<br>CITY COUNCIL | Hull AQMA No.1(A)                   | An area of the City Centre bordered to the west by Coltman Street, Hessle Road and Strickland Street, to the north by Anlaby Road, Carr Lane, Whitefriargate, Scale Lane and Silver Street, and the south and east by the rivers Humber and Hull respectively. | Shapefile  | 0          | 1   | 0    | 0   | 0       |
| 108   | 326     | Gateshead MBC                      | Gateshead AQMA No.1<br>(Town Centre | An area encompassing Gateshead town centre, from ArthurSt in the S to the edge of the railway line in the E, extending NE to where the A167,B1307 & BridgeSt across the Tyne,& W to include the edge of the railwayline, A184,& B1426 + Durham&Symphony        | PDF        | 0          | 1   | 0    | 0   | 0       |
| 98    | 327     | ELMBRIDGE BC                       | Esher AQMA                          | An area encompassing parts of Esher along parts of the High Street, Church Street, Esher Green and Lammas Lane                                                                                                                                                 | Shapefile  | 0          | 1   | 0    | 0   | 0       |
| 98    | 328     | ELMBRIDGE BC                       | Molesey AQMA                        | An area extending 50m either side of the centre line of Walton Road, Molesey between its junction with Tonbridge Road and Esher Road/Bridge Road.                                                                                                              | Shapefile  | 0          | 1   | 0    | 0   | 0       |
| 198   | 329     | PORTSMOUTH CITY COUNCIL            | Portsmouth AQMA No.1                | An area incorporating a section of Highbury Grove parallel to the A27, Cosham.                                                                                                                                                                                 | Dxf file   | 0          | 1   | 0    | 0   | 0       |
| 198   | 330     | PORTSMOUTH CITY COUNCIL            | Portsmouth AQMA No.2                | An area incorporating a section of Albert Road, Southsea.                                                                                                                                                                                                      | Dxf file   | 0          | 1   | 0    | 0   | 0       |
| 198   | 331     | PORTSMOUTH CITY<br>COUNCIL         | Portsmouth AQMA No.3                | An area incorporating a section of road stretching from Milton Road to Burrfields Road, Copnor.                                                                                                                                                                | Dxf file   | 0          | 1   | 0    | 0   | 0       |
| 198   | 332     | PORTSMOUTH CITY<br>COUNCIL         | Portsmouth AQMA No.4                | An area incorporating a section of Eastney Road, Eastney.                                                                                                                                                                                                      | Dxf file   | 0          | 1   | 0    | 0   | 0       |
| 198   | 333     | PORTSMOUTH CITY<br>COUNCIL         | Portsmouth AQMA No.5                | An area incorporating a section of Elm Grove, Southsea.                                                                                                                                                                                                        | Dxf file   | 0          | 1   | 0    | 0   | 0       |
| 198   | 334     | PORTSMOUTH CITY<br>COUNCIL         | Portsmouth AQMA No.6                | An area incorporating a section of road stretching from Fratton Road to London Road.                                                                                                                                                                           | Dxf file   | 0          | 1   | 0    | 0   | 0       |

| LA_ID | AQMA_ID | LOCAL_AUTH                 | TITLE                           | DESCRIPTIO                                                                                                                                                                                        | PROCESSING | NEW_REVISE | NO2 | PM10 | SO2 | BENZENE |
|-------|---------|----------------------------|---------------------------------|---------------------------------------------------------------------------------------------------------------------------------------------------------------------------------------------------|------------|------------|-----|------|-----|---------|
| 198   | 335     | PORTSMOUTH CITY COUNCIL    | Portsmouth AQMA No.7            | An area incorporating a network of roads in central Portsmouth including High Street, St Georges Road, Cambridge Road, St Michael Road, King Richard Road, Montgomery Way, and Hampshire Terrace. | Dxf file   | 0          | 1   | 0    | 0   | 0       |
| 198   | 336     | PORTSMOUTH CITY COUNCIL    | Portsmouth AQMA No.8            | An area incorporating a section of North Parade and London Road, Hilsea.                                                                                                                          | Dxf file   | 0          | 1   | 0    | 0   | 0       |
| 198   | 337     | PORTSMOUTH CITY<br>COUNCIL | Portsmouth AQMA No.9            | An area incorporating a section of road stretching from Milton Road to Eastern Road, Milton.                                                                                                      | Dxf file   | 0          | 1   | 0    | 0   | 0       |
| 198   | 338     | PORTSMOUTH CITY COUNCIL    | Portsmouth AQMA<br>No.10        | An area incorporating a section of Norway Road, Hilsea.                                                                                                                                           | Dxf file   | 0          | 1   | 0    | 0   | 0       |
| 198   | 339     | PORTSMOUTH CITY COUNCIL    | Portsmouth AQMA<br>No.11        | An area incorporating a network of roads stretching from Marketway to Lake Road to the M275.                                                                                                      | Dxf file   | 0          | 1   | 0    | 0   | 0       |
| 198   | 340     | PORTSMOUTH CITY COUNCIL    | Portsmouth AQMA<br>No.12        | An area incorporating a section of road stretching from The Hard to Queen Street, Portsea.                                                                                                        | Dxf file   | 0          | 1   | 0    | 0   | 0       |
| 198   | 341     | PORTSMOUTH CITY COUNCIL    | Portsmouth AQMA<br>No.13        | An area incorporating Northern Road to Southampton Road, Cosham.                                                                                                                                  | Dxf file   | 0          | 1   | 0    | 0   | 0       |
| 8     | 342     | Aylesbury Vale DC          | Tring Road AQMA                 | An area encompassing a stretch of the A41 Tring Road and properties bordering it between the Oakfield Road/King Edward Avenue Junction and Queen Street in Aylesbury.                             | Shapefile  | 0          | 1   | 0    | 0   | 0       |
| 232   | 343     | SLOUGH BC                  | Slough AQMA No.1                | An area encompassing land adjacent to the M4 motorway along the north carriageway between junctions 5 and 7, and along the south carriageway between junction 5 and Sutton Lane.                  | Digitised  | 0          | 1   | 0    | 0   | 0       |
| 232   | 344     | SLOUGH BC                  | Slough AQMA No.2:               | An area encompassing the A4 London Road east of junction 5 of the M4 motorway as far as Sutton Lane.                                                                                              | Digitised  | 0          | 1   | 0    | 0   | 0       |
| 299   | 345     | WAVERLEY BC                | Waverley AQMA No.1 -<br>Farnham | An area encompassing parts Farnham town centre.                                                                                                                                                   | Shapefile  | 0          | 1   | 0    | 0   | 0       |

| _LA_ID | AQMA_ID | LOCAL_AUTH                 | TITLE                                  | DESCRIPTIO                                                                                                                                                                                           | PROCESSING | NEW_REVISE | NO2 | PM10 | SO2 | BENZENE |
|--------|---------|----------------------------|----------------------------------------|------------------------------------------------------------------------------------------------------------------------------------------------------------------------------------------------------|------------|------------|-----|------|-----|---------|
| 299    | 346     | WAVERLEY BC                | Waverley AQMA No.2 -<br>Godalming      | An Area encompassing parts of Ockford Road and Flambard Way in Godalming.                                                                                                                            | Shapefile  | 0          | 1   | 0    | 0   | 0       |
| 299    | 347     | WAVERLEY BC                | Waverley AQMA No.3 -<br>Hindhead       | An area encompassing parts of Portsmouth Road and London Road in Hindhead.  An area encompassing parts of Blackpool                                                                                  | Shapefile  | 0          | 1   | 0    | 0   | 0       |
| 21     | 348     | BLACKPOOL BC               | Blackpool AQMA                         | Town Centre, and extending along Talbot Road to the seafront and Dickson Road to its junction with Pleasant Street.                                                                                  | Shapefile  | 0          | 1   | 0    | 0   | 0       |
| 254    | 349     | ST. ALBANS CITY COUNCIL    | St Albans AQMA No. 7                   | An area encompassing a number of domestic properties in Frogmore and Colney Street in the vicinity of the M25.                                                                                       | Shapefile  | 0          | 1   | 0    | 0   | 0       |
| 204    | 350     | REIGATE AND BANSTEAD<br>BC | AQMA No.4                              | An area encompassing Taisboro House, 30 London Road, Reigate at the southeast corner of the junction of the A217 and Rushworth Road.                                                                 | Shapefile  | 0          | 1   | 0    | 0   | 0       |
| 204    | 351     | REIGATE AND BANSTEAD<br>BC | AQMA No.5                              | An area encompassing the dwelling house at 1 Dean Lane, Hooley, RD1 3AH in the southeast corner of the junction of the A23 and Dean Lane.                                                            | Shapefile  | 0          | 1   | 0    | 0   | 0       |
| 193    | 352     | OXFORD CITY COUNCIL        | Oxford - Green Road<br>Roundabout AQMA | An area encompassing the Green Road Roundabout in Headington, Oxford and a number of properties nearby.                                                                                              | Digitised  | 0          | 1   | 0    | 0   | 0       |
| 197    | 353     | PLYMOUTH CITY COUNCIL      | AQMA No.1                              | An area encompassing Mutley Plain, and Mannamead Road from the junction with Mutley Plain to the junction with College Road.                                                                         | Shapefile  | 0          | 1   | 0    | 0   | 0       |
| 197    | 354     | PLYMOUTH CITY COUNCIL      | AQMA No.2                              | An area encompassing Exeter Street, between Charles Cross Roundabout and Cattedown Roundabout, and Embankment Road from Cattedown Roundabout to the junction of Stenlake Terrace and Hele's Terrace. | Shapefile  | 0          | 1   | 0    | 0   | 0       |
| 197    | 355     | PLYMOUTH CITY COUNCIL      | AQMA No.3                              | An area encompassing Exeter Street Petrol Station, St Thomas House, 77-79 Exeter Street and Holy Cross Roman Catholic School, Beaumont Road.                                                         | Shapefile  | 0          | 0   | 0    | 0   | 1       |

| LA ID | AQMA ID   | LOCAL AUTH       | TITLE                | DESCRIPTIO                                                                                                                                                                                                                                                    | PROCESSING | NEW REVISE | NO2  | PM10    | SO2 | BENZENE |
|-------|-----------|------------------|----------------------|---------------------------------------------------------------------------------------------------------------------------------------------------------------------------------------------------------------------------------------------------------------|------------|------------|------|---------|-----|---------|
| LA_ID | AQIIIA_ID | EGGAL_AGTIT      | IIICC                | BESONII 110                                                                                                                                                                                                                                                   | TROOLOGING | NEW_KEVIOE | 1102 | 1 14110 | 002 | DENZENE |
|       |           |                  |                      |                                                                                                                                                                                                                                                               |            |            |      |         |     |         |
| 239   | 356       | SOUTH HAMS DC    | A38 AQMA             | An area encompassing The Old Parsonage, Dean Prior near Buckfastleigh.                                                                                                                                                                                        | Digitised  | 0          | 1    | 0       | 0   | 0       |
| 186   | 357       | NORTHAMPTON BC   | Northampton AQMA No. | An area encompassing a number of properties along Bridge Street, Victoria Promenade and Victoria Gardens, including the Plough Hotel.                                                                                                                         | Shapefile  | 0          | 1    | 0       | 0   | 0       |
| 186   | 358       | NORTHAMPTON BC   | Northampton AQMA     | An area encompassing a number of properties along St James Road, Weedon Road, Harlestone Road and adjoining streets.                                                                                                                                          | Shapefile  | 0          | 1    | 0       | 0   | 0       |
| 417   | 360       | BALLYMONEY       | Ballymoney AQMA      | An area in the northwest of Ballymoney, bounded to the east by the railway line, to the north by the A26 and to the west by the B66.                                                                                                                          | Digitised  | 0          | 0    | 1       | 0   | 0       |
| 425   | 362       | DERRY CITY       | Derry AQMA           | An area encompassing parts of Creggan<br>Road, Windsor Terrace on Infirmary Road,<br>Creggan Street and Marlborough Terrace on<br>Lone Moor Road                                                                                                              | Digitised  | 0          | 1    | 0       | 0   | 0       |
| 247   | 363       | SOUTH RIBBLE BC  | AQMA No.1            | The stretch of road between the junction of Priory lane/Cop lane and the A59 Liverpool Road, Penwortham. From Kingsway to the north of Priory Lane; Queensway to Kingsway along the A59 Liverpool Road and up to and including property number 32 of Cop Lane | Shapefile  | 0          | 1    | 0       | 0   | 0       |
| 247   | 364       | SOUTH RIBBLE BC  | AQMA No.2            | An area encompassing the A6/A675 Victoria Road in Walton-le-Dale between the Bridge Inn/Ribble Crescent to the north and the Yew Tree Inn to the south.                                                                                                       | Shapefile  | 0          | 1    | 0       | 0   | 0       |
|       | 005       | COUTU DIDE! 5.50 | AOMA N. S            | An area encompassing the junction of Leyland Road and Brownedge Road, Lostock Hall and the roads leading up to it from the Fir Trees Road in the north, Avondale drive to the east and St James'                                                              | Ohana ('   |            | ,    |         |     |         |
| 247   | 365       | SOUTH RIBBLE BC  | AQMA No.3            | Close/Victoria St to the southeast.  An area along Station Road, in Bamber Bridge between St Mary's Road/Eaveswood Close to the north and Havelock                                                                                                            | Shapefile  | 0          | 1    | 0       | 0   | 0       |
| 247   | 366       | SOUTH RIBBLE BC  | AQMA No.4            | Road/Church Road to the south.                                                                                                                                                                                                                                | Shapefile  | 0          | 1    | 0       | 0   | 0       |

| LAID             | AQMA ID | LOCAL AUTH                 | TITLE                             | DESCRIPTIO                                                                                                                                                                             | PROCESSING | NEW REVISE | NO2 | PM10 | SO2 | BENZENE |
|------------------|---------|----------------------------|-----------------------------------|----------------------------------------------------------------------------------------------------------------------------------------------------------------------------------------|------------|------------|-----|------|-----|---------|
| <b>LA_ID</b> 279 | 367     | TEWKESBURY BC              | Withy Bridge AQMA                 | An area in the southeast corner of Junction 10 on the M5 encompassing property along Withybridge Gardens.                                                                              | Shapefile  | 0          | 1   | 0    | 0   | 0       |
| 252              | 368     | Southampton City Council   | AQMA No.1 (Bevois<br>Valley)      | An area along Onslow Road from Bevois Hill done to (and encompassing) the Charlotte Place Roundabout                                                                                   | Shapefile  | 0          | 1   | 0    | 0   | 0       |
| 252              | 369     | Southampton City Council   | AQMA No.2 (Bitterne<br>Road West) | An area along Bitterne Road West from the junction with Hawleswood Road/Quayside Road to the junction with Maybray King Way and Little Lance's Hill                                    | Shapefile  | 0          | 1   | 0    | 0   | 0       |
| 252              | 370     | Southampton City Council   | AQMA No.3 (Winchester Road)       | An area along Winchester Rd, from the roundabout where Winchester Rd, Hill Lane and Burgess Rd meet, extending along Winchester Rd and ceasing bf the junction with Ashwood Gardens    | Shapefile  | 0          | 1   | 0    | 0   | 0       |
| 252              | 371     | Southampton City Council   | AQMA No.4 (Town<br>Quay)          | An area along the A33 Town Quay between West Quay Road Roundabout and Terminus Terrace/entrance to Ocean Village in Canute Road, along Platform Road                                   | Shapefile  | 0          | 1   | 0    | 0   | 0       |
| 252              | 372     | Southampton City Council   | AQMA No.5 (Redbridge<br>Road)     | An area encompassing the Redbridge Road Flyover and Roundabout and sections of the approaching roads                                                                                   | Shapefile  | 0          | 1   | 0    | 0   | 0       |
| 252              | 373     | Southampton City Council   | AQMA No.6 (Romsey<br>Road)        | An area encompassing part of Romsey<br>Road and its junction with Winchester<br>Road/Teboura Way                                                                                       | Shapefile  | 0          | 1   | 0    | 0   | 0       |
| 23               | 374     | BOLSOVER DC                | Barlborough AQMA                  | A single property adjacent to the A619/616 roundabout in Barlborough.  An area encompassing the Lady Bay                                                                               | Shapefile  | 0          | 1   | 0    | 0   | 0       |
| 216              | 375     | RUSHCLIFFE BC              | AQMA No.1                         | Bridge/Radcliffe Road junction, the Trent<br>Bridge/Loughborough Road/Radcliffe Road<br>junction and the Wilford lane/Loughborough<br>Road/Melton Road junction in West<br>Bridgeford. | Shapefile  | 0          | 1   | 0    | 0   | 0       |
| 216              | 376     | RUSHCLIFFE BC              | AQMA No.2                         | An area encompassing the A52 southern ring road between the Borough boundary and the eastern side of Nottingham Knight Roundabout.                                                     | Shapefile  | 0          | 1   | 0    | 0   | 0       |
| 111              | 378     | GLOUCESTER CITY<br>COUNCIL | Barton Street AQMA                | An area encompassing Barton Street,<br>Gloucester from its junction with Trier<br>Way/Bruton Way to the northwest and Upton<br>Street to the southeast.                                | Shapefile  | 0          | 1   | 0    | 0   | 0       |

| LA_ID | AQMA ID    | LOCAL AUTH                   | TITLE                                                    | DESCRIPTIO                                                                                                                                                                          | PROCESSING          | NEW REVISE | NO2      | PM10 | SO2 | BENZENE |
|-------|------------|------------------------------|----------------------------------------------------------|-------------------------------------------------------------------------------------------------------------------------------------------------------------------------------------|---------------------|------------|----------|------|-----|---------|
|       | _          | GLOUCESTER CITY              |                                                          | An area encompassing the junction of St                                                                                                                                             |                     |            | NO2<br>1 | 0    | 0   |         |
| 111   | 379<br>381 | PRESTON BC                   | Priory Road AQMA  AQMA No. 1                             | Oswalds Road and Priory Road.  An area encompassing a number of properties between Church Street and Percy Street adjacent to the junctions of these roads and the A6/A59 Ringway.  | Shapefile Shapefile | 0          | 1        | 0    | 0   | 0       |
| 199   | 382        | PRESTON BC                   | AQMA No.2                                                | An area encompassing a number of properties in the vicinity of the junction of the A5085 Blackpool Road and Plungington Road.                                                       | Shapefile           | 0          | 1        | 0    | 0   | 0       |
| 178   | 383        | NORTH LINCOLNSHIRE           | Scunthorpe AQMA                                          | An area incorporating part of the town of Scunthorpe and an area to the east of Scunthorpe including the site of the steelworks.                                                    | Mapinfo             | 0          | 0        | 1    | 0   | 0       |
| 43    | 384        | CALDERDALE MBC               | Calderdale AQMA                                          | An area along the A629 between 2 Elm View and 389 Huddersfield Road ("The Punch Bowl").                                                                                             | Mapinfo             | 0          | 1        | 0    | 0   | 0       |
| 367   | 385        | EAST DUNBARTONSHIRE          | Kirkintilloch Road AQMA                                  | An area encompassing a 60m wide corridor along the A803 Kirkintilloch Road, Bishopbriggs between the council's border with Glasgow city and a point 30m north of Cadder Roundabout. | Shapefile           | 0          | 1        | 1    | 0   | 0       |
| 245   | 386        | SOUTH<br>NORTHAMPTONSHIRE DC | Towcester AQMA                                           | An area encompassing Watling Street (A5) from the Saracens Head crossroads to Silverstone Brook (adjacent to 131 Watling Street) in Towcester.                                      | Shapefile           | 0          | 1        | 0    | 0   | 0       |
| 20    | 387        | BLACKBURN WITH DARWEN        | AQMA 1 - Intack                                          | An area encompassing the junction between Accrington Road, Whitebirk Road, St Ives Road and Shadsworth Road in Intack, Blackburn.                                                   | Shapefile           | 0          | 1        | 0    | 0   | 0       |
| 20    | 388        | BLACKBURN WITH DARWEN        | AQMA 2 - Bastwell                                        | An area encompassing a section of Whalley New Road in Bastwell, including the junctions with Maple Street, Plane Street and Whalley Range.                                          | Shapefile           | 0          | 1        | 0    | 0   | 0       |
| 20    | 389        | BLACKBURN WITH DARWEN        | AQMA 3 - A666<br>between Robert Street<br>and Wraith Str | An area along the A666 (Duckworth<br>Street/Market Street/Bolton Road) in<br>Darwen, between Robert Street and Wraith<br>Street.                                                    | Shapefile           | 0          | 1        | 0    | 0   | 0       |
| 20    | 390        | BLACKBURN WITH DARWEN        | AQMA 4 - Witton                                          | An area encompassing the junction of Redlam, Preston Old Road and Buncer Lane in Witton, Blackburn.                                                                                 | Shapefile           | 0          | 1        | 0    | 0   | 0       |
| 20    | 391        | BLACKBURN WITH DARWEN        | AQMA 5 - Earcroft                                        | A section of the A666 Blackburn Road between the M65 and Redvers Road.                                                                                                              | Shapefile           | 0          | 1        | 0    | 0   | 0       |

|       |         |                        |                           |                                                                                                                                                                                   | I          |            |     |      |     |         |
|-------|---------|------------------------|---------------------------|-----------------------------------------------------------------------------------------------------------------------------------------------------------------------------------|------------|------------|-----|------|-----|---------|
| LA_ID | AQMA_ID | LOCAL_AUTH             | TITLE                     | DESCRIPTIO                                                                                                                                                                        | PROCESSING | NEW_REVISE | NO2 | PM10 | SO2 | BENZENE |
| 169   | 394     | Newcastle City Council | AQMA No.5 (Gosforth)      | An area encompassing parts of the B1318 and A189 in Gosforth                                                                                                                      | Shapefile  | 0          | 1   | 0    | 0   | 0       |
| 275   | 395     | TEIGNBRIDGE DC         | Teignmouth AQMA           | An area encompassing Bitton Park Road and properties to either side, from a point east of the junction with Mill Lane to the junction with Exeter Road.                           | Shapefile  | 0          | 1   | 0    | 0   | 0       |
| 275   | 396     | TEIGNBRIDGE DC         | Newton Abbot AQMA         | An area encompassing a major part of Newton Abbot Town Centre.                                                                                                                    | Shapefile  | 0          | 1   | 0    | 0   | 0       |
| 275   | 397     | TEIGNBRIDGE DC         | Dawlish AQMA              | An area encompassing Iddesleigh Terrace, Dawlish and adjacent properties.                                                                                                         | Shapefile  | 0          | 1   | 0    | 0   | 0       |
| 275   | 398     | TEIGNBRIDGE DC         | Kingskerswell AQMA        | An area encompassing the A380 and nearby properties between the Penn Inn Roundabout in Newton Abbot to the north and the borough boundary near Kerswell Gardens to the south.     | Shapefile  | 0          | 1   | 0    | 0   | 0       |
| 287   | 399     | TUNBRIDGE WELLS BC     | A26 AQMA                  | An area extending 80m either side of the road centre line along the A26 London Road, Southborough Grosvenor Road and the junction with the A264 Mount Ephraim in Tunbridge Wells. | Shapefile  | 0          | 1   | 0    | 0   | 0       |
| 131   | 400     | HUNTINGDONSHIRE DC     | Huntingdon AQMA           | An area encompassing the southern part of the town centre, bounded largely by the A141 to the west, A14 to the south and the river to the east.                                   | Shapefile  | 0          | 1   | 0    | 0   | 0       |
| 131   | 401     | HUNTINGDONSHIRE DC     | St Neots AQMA             | An area encompassing the junction of the High Street, St Neots, with New Street and South Street.                                                                                 | Shapefile  | 0          | 1   | 0    | 0   | 0       |
| 1     | 402     | ADUR DC                | Shoreham AQMA             | An area encompassing the High Street,<br>Shoreham-by-Sea between the Ropetackle<br>Roundabout and Surry Street.                                                                   | Shapefile  | 0          | 1   | 0    | 0   | 0       |
| 1     | 403     | ADUR DC                | Southwick AQMA            | An area encompassing the Old Shoreham Road, Southwick between Kinston Lane and Lower Drive.                                                                                       | Shapefile  | 0          | 1   | 0    | 0   | 0       |
| 146   | 404     | LEWES DC               | Lewes Town Centre<br>AQMA | An area encompassing a section of Lewes<br>Town Centre extending north to include the<br>Police Station, south to St Andrews Place.                                               | Digitised  | 0          | 1   | 0    | 0   | 0       |
| 48    | 405     | Carlisle City Council  | A7 AQMA                   | An area encompassing the A7 between Hardwicke Circus and J44 of the M6, and Brampton Road for a distance of 100m from the Stanwix Bank junction.                                  | Shapefile  | 0          | 1   | 0    | 0   | 0       |

| _LA_ID | AQMA_ID | LOCAL_AUTH        | TITLE                         | DESCRIPTIO                                                                            | PROCESSING | NEW_REVISE | NO2 | PM10 | SO2 | BENZENE |
|--------|---------|-------------------|-------------------------------|---------------------------------------------------------------------------------------|------------|------------|-----|------|-----|---------|
|        |         |                   |                               | An area encompassing the whole of Fawley village, including all those properties in   |            |            |     |      |     |         |
|        |         |                   |                               | Church Lane, Marsh Lane, Copthorne Road,                                              |            |            |     |      |     |         |
|        |         |                   |                               | Ashlett Road (until the junction with Stonehills) and Calshot Road. The AQMA is       |            |            |     |      |     |         |
| 167    | 406     | NEW FOREST DO     | Fourley A ONAA                | due to emissions of sulphur dioxide                                                   | Chanofile  | 0          | 0   | 0    | 1   | 0       |
| 167    | 406     | NEW FOREST DC     | Fawley AQMA                   | (incomplete)                                                                          | Shapefile  | 0          | 0   | 0    | '   |         |
|        |         |                   |                               | An area centred on the Army and Navy roundabout in Chelmsford and                     |            |            |     |      |     |         |
| 53     | 407     | CHELMSFORD BC     | Chelmsford AQMA               | encompassing several roads leading into it.                                           | Shapefile  | 0          | 1   | 0    | 0   | 0       |
|        |         |                   |                               | An area encompassing a number of properties in the vicinity of the Great Central      |            |            |     |      |     |         |
|        |         |                   |                               | Railway locomotive engineering shed in                                                |            |            |     |      |     |         |
|        |         |                   |                               | Loughborough. The private residential properties contained within the Area are;       |            |            |     |      |     |         |
| 52     | 408     | CHARNWOOD BC      | Great Central Railway<br>AQMA | Queens Road 62-74; Warner Place 33-39; (incomplete)                                   | Mapinfo    | 0          | 0   | 0    | 1   | 0       |
|        | 400     | CHARTWOOD BO      | AQIVIA                        | An area encompassing twenty properties on                                             | Wapiilio   | Ü          | 0   |      | '   |         |
|        |         |                   |                               | parts of Iona Drive and Tiree Close next to                                           |            |            |     |      |     |         |
| 40     | 409     | BROXTOWE BC       | Broxtowe AQMA No.1            | the M1 motorway in Trowell, Nottingham.                                               | Shapefile  | 0          | 1   | 0    | 0   | 0       |
|        |         |                   |                               | An area encompassing two properties on Derbyshire Avenue next to the M1 motorway      |            |            |     |      |     |         |
| 40     | 410     | BROXTOWE BC       | Broxtowe AQMA No.2            | in Trowell, Nottingham.                                                               | Shapefile  | 0          | 1   | 0    | 0   | 0       |
|        |         |                   |                               | An area encompassing a single property on                                             |            |            |     |      |     |         |
| 40     | 411     | BROXTOWE BC       | Broxtowe AQMA No.3            | Nottingham Road next to the M1 motorway in Trowell, Nottingham.                       | Shapefile  | 0          | 1   | 0    | 0   | 0       |
| 40     | 411     | BROXTOWL BC       | BIOXIOWE AQIVIA NO.5          | An area encompassing fourteen properties                                              | Shapenie   | U          | ı   | 0    | 0   | U       |
|        |         |                   |                               | on parts of Nottingham Road, Nottingham, and Nottingham Road and Back Lane,           |            |            |     |      |     |         |
|        |         |                   |                               | Nuthall next to the M1 motorway in Trowell,                                           |            |            |     |      |     |         |
| 40     | 412     | BROXTOWE BC       | Broxtowe AQMA No.4            | Nottingham.                                                                           | Shapefile  | 0          | 1   | 0    | 0   | 0       |
| 439    | 413     | Cornwall Council  | Kerrier AQMA                  | An area encompassing the Cambourne, Redruth and Pool regeneration area.               | Shapefile  | 0          | 1   | 0    | 0   | 0       |
|        |         | 22                |                               | An area of Coatbridge, extending along                                                | 2          |            | •   |      |     |         |
|        |         |                   |                               | Whiflet Street and North Road and                                                     |            |            |     |      |     |         |
| 379    | 414     | NORTH LANARKSHIRE | Coatbridge AQMA               | encompassing buildings fronting the road.  An area of Chapelhall extending along Main | Digitised  | 0          | 0   | 1    | 0   | 0       |
|        |         |                   |                               | Street, Bellside Road and Lauchope Street                                             |            |            |     |      |     |         |
|        |         |                   |                               | and extending to cover a number of properties close to the junctions of these         |            |            |     |      |     |         |
| 379    | 415     | NORTH LANARKSHIRE | Chapelhall AQMA               | roads.                                                                                | Digitised  | 0          | 0   | 1    | 0   | 0       |

| LA_ID | AQMA ID | LOCAL AUTH        | TITLE                              | DESCRIPTIO                                                                                                                                                      | PROCESSING | NEW REVISE | NO2 | PM10 | SO2 | BENZENE |
|-------|---------|-------------------|------------------------------------|-----------------------------------------------------------------------------------------------------------------------------------------------------------------|------------|------------|-----|------|-----|---------|
| 379   | 416     | NORTH LANARKSHIRE | Motherwell AQMA                    | An area encompassing part of the centre of Motherwell to the north of the civic centre in the vicinity of Merry Street, Menteith Road and Arbles Road.          | Digitised  | 0          | 0   | 1    | 0   | 0       |
| 382   | 417     | Renfrewshire      | Paisley AQMA<br>(amended)          | An area encompassing a large part of central Paisley and extending a short distance along some radial roads.                                                    | Shapefile  | 1          | 1   | 0    | 0   | 0       |
| 371   | 418     | FALKIRK COUNCIL   | Grangemouth AQMA                   | An area encompassing Grangemouth petrochemical complex and adjacent areas.  An area of central Warrington bounded by                                            | Digitised  | 0          | 0   | 0    | 1   | 0       |
| 295   | 419     | WARRINGTON MBC    | Warrington AQMA No.2               | Parker Street, Wilson Patten Street, Bold Street, Museum Street, Winmarleigh Street and Sankey Street.                                                          | Digitised  | 0          | 1   | 0    | 0   | 0       |
| 297   | 420     | WATFORD BC        | AQMA No.1 (St Albans Rd)           | An area encompassing a number of properties along on St Albans Rd and Wellington Road, Watford.                                                                 | Shapefile  | 0          | 1   | 0    | 0   | 0       |
| 297   | 421     | WATFORD BC        | AQMA No.2 (Vicarage Rd)            | An area encompassing a number of properties along Vicarage Rd, St Albans.                                                                                       | Shapefile  | 0          | 1   | 0    | 0   | 0       |
| 297   | 422     | WATFORD BC        | AQMA No.3 (Aldenham Road)          | An area encompassing the Railway Arms Public House, Aldenham Road, Watford.                                                                                     | Shapefile  | 0          | 1   | 0    | 0   | 0       |
| 297   | 423     | WATFORD BC        | AQMA No.4 (Chalk Hill)             | An area encompassing no.12 Chalk Hill, Watford.                                                                                                                 | Shapefile  | 0          | 1   | 0    | 0   | 0       |
| 297   | 424     | WATFORD BC        | AQMA No.5<br>(A405/Horseshoe Lane) | An area encompassing a number of properties in the vicinity of the junction between St Albans Road and Horseshoe Lane, Watford.                                 | Shapefile  | 0          | 1   | 0    | 0   | 0       |
| 297   | 425     | WATFORD BC        | AQMA No.6<br>(M1/Meriden)          | An area encompassing a number of properties on Ravenscroft, The Gossamers and Eastlea Avenue, Meriden.                                                          | Shapefile  | 0          | 1   | 0    | 0   | 0       |
| 434   | 426     | NEWRY & MOURNE    | St Mary Street AQMA                | An area encompassing St Mary Street between its junction with Mill Street to the north and William Street to the south, including adjacent land and properties. | MapInfo    | 0          | 1   | 1    | 0   | 0       |
| 434   | 427     | NEWRY & MOURNE    | Water Street AQMA                  | An area encompassing Water Street between its junction with Trevor Hill to the north and High Street to the south, including adjacent land and properties.      | MapInfo    | 0          | 1   | 1    | 0   | 0       |

| LA ID | AQMA ID | LOCAL AUTH             | TITLE                   | DESCRIPTIO                                                                     | PROCESSING | NEW REVISE | NO2 | PM10 | SO2      | BENZENE |
|-------|---------|------------------------|-------------------------|--------------------------------------------------------------------------------|------------|------------|-----|------|----------|---------|
|       | 7147    |                        |                         | An area encompassing Kilmorey Street                                           |            |            |     |      |          |         |
|       |         |                        |                         | between its junction with William Street to                                    |            |            |     |      |          | 1       |
|       |         |                        |                         | the north and Custom House Lane to the                                         |            |            |     |      |          | 1       |
| 40.4  | 400     | NEW DV & MOUDNE        | 161 01 1 014            | south, including adjacent land and                                             |            |            |     | _    |          |         |
| 434   | 428     | NEWRY & MOURNE         | Kilmorey Street AQMA    | properties.                                                                    | MapInfo    | 0          | 1   | 1    | 0        | 0       |
|       |         |                        |                         | An area encompassing Bridge Street between its junction with William Street to |            |            |     |      |          | 1       |
|       |         |                        |                         | the north and to the south, and also                                           |            |            |     |      |          | 1       |
|       |         |                        |                         | including Basinview Terrace up yo yhr                                          |            |            |     |      |          | 1       |
|       |         |                        |                         | junction with Dublin Road including adjacent                                   |            |            |     |      |          | 1       |
| 434   | 429     | NEWRY & MOURNE         | Bridge Street AQMA      | land and properties.                                                           | MapInfo    | 0          | 1   | 1    | 0        | 0       |
|       |         |                        |                         | An area encompassing Canal Street                                              | •          |            |     |      |          |         |
|       |         |                        |                         | between its junction with Chequer Hill; and                                    |            |            |     |      |          | 1       |
|       |         |                        |                         | Barrack Street to the north and Sugar Island                                   |            |            |     |      |          |         |
|       |         |                        |                         | to the south and including New Street to the                                   |            |            |     |      |          |         |
| 434   | 430     | NEWRY & MOURNE         | Canal Street AQMA       | east and adjacent land and properties.                                         | MapInfo    | 0          | 1   | 1    | 0        | 0       |
|       |         | COLITILICTAFFORDCLUDE  | A COMA No. 4            | An area encompassing Woodbank House,                                           |            |            |     |      |          | 1       |
| 250   | 431     | SOUTH STAFFORDSHIRE DC | AQMA No.1<br>(Woodbank) | Teddesley Road, Penkridge and the adjacent M6 Motorway.                        | Shapefile  | 0          | 1   | 0    | 0        | 0       |
| 230   | 431     | DC                     | (WOOdbank)              | An area encompassing a number of                                               | Shapenie   | U          |     | U    | U        |         |
|       |         | SOUTH STAFFORDSHIRE    |                         | properties on Bursnips Road, Essington and                                     |            |            |     |      |          | 1       |
| 250   | 432     | DC                     | AQMA No.2 (Bursnips)    | the adjacent M6 Motorway.                                                      | Shapefile  | 0          | 1   | 0    | 0        | 0       |
|       | .02     |                        | / (Care in po)          | An area encompassing properties adjacent                                       | - Chapenie | , i        |     | Ť    | Ť        |         |
|       |         | SOUTH STAFFORDSHIRE    | AQMA No.3               | to the Canock Road (A460) as it passes                                         |            |            |     |      |          | 1       |
| 250   | 433     | DC                     | (Featherstone)          | through the village of Featherstone.                                           | Shapefile  | 0          | 1   | 0    | 0        | 0       |
|       |         |                        |                         | An area encompassing properties on the                                         |            |            |     |      |          |         |
|       |         |                        |                         | western side of Wolverhampton Road                                             |            |            |     |      |          |         |
|       |         | 001171107177070        |                         | (A4601), Wedges Mills from its junction with                                   |            |            |     |      |          | 1       |
| 050   | 404     | SOUTH STAFFORDSHIRE    | AQMA No.4 (Wedges       | Wood Lane for a distance of 200m                                               | Chanafila  | 0          | 1   | _    |          |         |
| 250   | 434     | DC                     | Mills)                  | northwards.  An area encompassing Bridge Street, from                          | Shapefile  | 0          | 1   | 0    | 0        | 0       |
|       |         |                        |                         | its junction with Newmarket Street up to and                                   |            |            |     |      |          | 1       |
|       |         |                        |                         | including the area around the junction with                                    |            |            |     |      |          | 1       |
| 403   | 435     | MONMOUTHSHIRE COUNTY   | Usk AQMA                | Castle Parade and Porthycarne Street.                                          | MapInfo    | 0          | 1   | 0    | 0        | 0       |
|       |         |                        |                         | An area encompassing the seciton of Main                                       |            | 1          | •   |      | <u> </u> |         |
|       |         |                        |                         | Street, Dungiven between the River Roe                                         |            |            |     |      |          | 1       |
| 430   | 436     | Limavady               | Dungiven AQMA           | Bridge and B64 Garvagh Road                                                    | PDF        | 0          | 1   | 0    | 0        | 0       |
|       |         |                        |                         | An area encompassing the junction between                                      |            |            |     |      |          |         |
|       |         |                        | Bargates (Leominster)   | the A44 (Bargates) and B4361 (Dishley                                          |            |            |     |      |          | 1       |
| 126   | 437     | HEREFORDSHIRE COUNCIL  | AQMA                    | Street/Cursneh Road) in Leominister.                                           | Digitised  | 0          | 1   | 0    | 0        | 0       |
|       |         |                        |                         |                                                                                |            |            |     |      |          | 1       |
|       |         |                        |                         | An area encompassing the junction of                                           |            |            |     |      |          | 1       |
|       |         |                        |                         | Gosport Road, Redlands Lane and                                                |            |            |     |      |          | 1       |
| 103   | 438     | FAREHAM BC             | Fareham AQMA            | Newgate Lane, and the surrounding area.                                        | Shapefile  | 0          | 1   | 0    | 0        | 0       |

| _LA_ID | AQMA_ID | LOCAL_AUTH                 | TITLE                | DESCRIPTIO                                                                                                                                                                                                                                     | PROCESSING | NEW_REVISE | NO2 | PM10 | SO2 | BENZENE |
|--------|---------|----------------------------|----------------------|------------------------------------------------------------------------------------------------------------------------------------------------------------------------------------------------------------------------------------------------|------------|------------|-----|------|-----|---------|
| 28     | 439     | BOURNEMOUTH BC             | Bournemouth AQMA     | An area encompassing a stretch of Wimborne Road between the junctions with Calvin Road to the north and Bryanstone Road to the south.                                                                                                          | MapInfo    | 0          | 1   | 0    | 0   | 0       |
| 246    | 440     | South Oxfordshire DC       |                      | An area extending either side of Wallingford High Street from just west of Wallingford Bridge to the junction with Croft Road/St Georges Road.                                                                                                 |            | 1          | 1   | 0    | 0   | 0       |
|        | 440     | South Oxiolashire DC       | Wallingford AQMA     | Georges Road.                                                                                                                                                                                                                                  | Shapefile  | '          |     | 0    | 0   |         |
| 133    | 441     | IPSWICH BC                 | Ipswich AQMA No.1    | An area encompassing the junction of Norwich Road, Chevalier Street and Valley Road in Ipswich.                                                                                                                                                | Digitised  | 0          | 1   | 0    | 0   | 0       |
| 133    | 442     | IPSWICH BC                 | Ipswich AQMA No.2    | An area encompassing the junction of Crown Street with Fonnereau Road, St Margarets Street and St Margarets Plain.                                                                                                                             | Digitised  | 0          | 1   | 0    | 0   | 0       |
| 133    | 443     | IPSWICH BC                 | lpswich AQMA No.3    | An area encompassing the junction<br>Grimwade Street with St Helens Street, the<br>Starr Lane gyratory system including Fore<br>Street, Salthouse Street, Key Street, College<br>Street, Bridge Street, Foundation Street and<br>Slade Street. | Digitised  | 0          | 1   | 0    | 0   | 0       |
| 46     | 444     | CANTERBURY CITY COUNCIL    | Canterbury AQMA No.1 | An area encompassing parts of Broad Street (from No. 35 to the junction with Military Road) and Military Road (from this point to just beyond the junction with Union Street).                                                                 | Shapefile  | 0          | 1   | 0    | 0   | 0       |
| 280    | 445     | THANET DC                  | Birchington AQMA     | An area encompassing the Square,<br>Birchington and sections of the roads<br>leading in to it including Station Road and<br>Canterbury Road.                                                                                                   | Digitised  | 0          | 1   | 0    | 0   | 0       |
| 292    | 446     | WAKEFIELD CITY MBC         | Wakefield AQMA No.3  | An area along the entire M62 motorway within the Metropolitan District of Wakefield.                                                                                                                                                           | MapInfo    | 0          | 1   | 0    | 0   | 0       |
| 292    | 447     | WAKEFIELD CITY MBC         | Wakefield AQMA No.4  | An area encompassing most of the Wakefield urban area.                                                                                                                                                                                         | MapInfo    | 0          | 1   | 0    | 0   | 0       |
| 204    | 448     | REIGATE AND BANSTEAD<br>BC | AQMA No.6            | An area encompassing the house "Highlands" near the junction of the A217 Brighton Road with Margery Lane and Blackhorse Lane.                                                                                                                  | Shapefile  | 0          | 1   | 0    | 0   | 0       |
| 204    | 449     | REIGATE AND BANSTEAD<br>BC | AQMA No.9            | An area encompassing Reigate High Street and the section of Church Street between the High Street and Bancroft Road.                                                                                                                           | Shapefile  | 0          | 1   | 0    | 0   | 0       |
| 19     | 450     | BLABY DC                   | AQMA 4A              | The B4114 St Johns, between the Foxhunter roundabout and Fosse Park.                                                                                                                                                                           | Shapefile  | 1          | 1   | 0    | 0   | 0       |

| _LA_ID | AQMA_ID | LOCAL_AUTH         | TITLE                                     | DESCRIPTIO                                                                                                                                                                                                          | PROCESSING | NEW_REVISE | NO2 | PM10 | SO2 | BENZENE |
|--------|---------|--------------------|-------------------------------------------|---------------------------------------------------------------------------------------------------------------------------------------------------------------------------------------------------------------------|------------|------------|-----|------|-----|---------|
| 19     | 451     | BLABY DC           | AQMA 4B                                   | B582 Enderby Road, Whetstone                                                                                                                                                                                        | Shapefile  | 1          | 1   | 0    | 0   | 0       |
| 19     | 452     | BLABY DC           | AQMA 5                                    | The area around the junction of the A46,<br>Leicester                                                                                                                                                               | Shapefile  | 1          | 1   | 0    | 0   | 0       |
| 95     | 453     | EASTLEIGH BC       | Eastleigh AQMA No.2 (M3)                  | An area extending either side of the M3 motorway between junctions 12 to 14.                                                                                                                                        | Shapefile  | 0          | 1   | 0    | 0   | 0       |
| 95     | 454     | EASTLEIGH BC       | Eastleigh AQMA No.3                       | An area encompassing a number of properties along Hamble Lane, Bursledon between the junctions with Jurd Way and Portsmouth Road.                                                                                   | Shapefile  | 0          | 1   | 0    | 0   | 0       |
| 43     | 455     | CALDERDALE MBC     | Calderdale AQMA No.2                      | An area commencing adjacent to West Mills, West Street, Sowerby Bridge and extending along Town Hall Street and Wharf Street and ending in Upper Bolton Brow on Pye Nest Road and on Wakefield Road in Bolton Brow. | MapInfo    | 0          | 1   | 0    | 0   | 0       |
| 104    | 456     | FENLAND DC         | Wisbech AQMA No.3<br>(NO2)                | An area extending along the B198 Lynn<br>Road between Freedom Bridge Roundabout<br>and Mount Pleasant Road and along the<br>A1101, from Sandylands, along Churchill<br>Road to just past Westmead Avenue.           | Shapefile  | 0          | 1   | 0    | 0   | 0       |
| 131    | 457     | HUNTINGDONSHIRE DC | Brampton AQMA                             | An area encompassing properties at Wood View, Nursery Cottages, Thrapston Road, Bliss Close and Flamsteed Drive close to the A14 in Brampton and Hinchingbrooke                                                     | Shapefile  | 0          | 1   | 0    | 0   | 0       |
| 131    | 458     | HUNTINGDONSHIRE DC | Hemingford to<br>Fenstanton (A14)<br>AQMA | An area encompassing a number of properties either side of the A14 between Hemingford and Fenstanton.                                                                                                               | Shapefile  | 0          | 1   | 0    | 0   | 0       |
| 228    | 459     | SEVENOAKS DC       | AQMA No. 8 (Swanley<br>Town Centre)       | An area encompassing Swanley Town<br>Centre, High Street and London Road                                                                                                                                            | MapInfo    | 0          | 1   | 0    | 0   | 0       |
| 228    | 460     | SEVENOAKS DC       | AQMA No.9 (Seal High<br>Street)           | An area encompassing Seal High Street.                                                                                                                                                                              | MapInfo    | 0          | 1   | 0    | 0   | 0       |
| 228    | 461     | SEVENOAKS DC       | AQMA No.10<br>(Sevenoaks High Street)     | An area encompassing Sevenoaks High Street.                                                                                                                                                                         | MapInfo    | 0          | 1   | 0    | 0   | 0       |

| LA_ID | AQMA_ID | LOCAL_AUTH                 | TITLE                                    | DESCRIPTIO                                                                                                                                                                                                                                                     | PROCESSING          | NEW_REVISE | NO2 | PM10 | SO2 | BENZENE |
|-------|---------|----------------------------|------------------------------------------|----------------------------------------------------------------------------------------------------------------------------------------------------------------------------------------------------------------------------------------------------------------|---------------------|------------|-----|------|-----|---------|
| 228   | 462     | SEVENOAKS DC               | AQMA No.11<br>(Westerham Town<br>Centre) | An area encompassing Westerham Town Centre.                                                                                                                                                                                                                    | MapInfo             | 0          | 1   | 0    | 0   | 0       |
| 228   | 463     | SEVENOAKS DC               | AQMA No.12<br>(Sevenoaks Bat & Ball)     | An area surrounding the junction of the A225 and A25 in Sevenoaks.                                                                                                                                                                                             | MapInfo             | 0          | 1   | 0    | 0   | 0       |
| 341   | 464     | LONDON BOROUGH OF HAVERING | Havering AQMA                            | An area encompassing the entire London Borough of Havering.                                                                                                                                                                                                    | Borough<br>boundary | 0          | 1   | 1    | 0   | 0       |
| 104   | 465     | FENLAND DC                 | Whittlesey AQMA No.1 (SO2)               | An area along roads and cycle routes to the west and northwest of Whittlesey brickworks and an area covering roads, footpaths, dwellings, schools and public open spaces to the east of Whittlesey brickworks.                                                 | Shapefile           | 0          | 0   | 0    | 1   | 0       |
| 265   | 466     | SUFFOLK COASTAL DC         | Woodbridge AQMA                          | An area encompassing a number of properties near the junction of Lime Kiln Quay Road, Thoroughfare and St John's Street in Woodbridge.                                                                                                                         | Shapefile           | 0          | 1   | 0    | 0   | 0       |
| 201   | 467     | Reading Borough Council    | Reading AQMA                             | An area covering Reading Town Centre, areas along the major radial road routes into Reading (including J11 of the M4) and along the railway lines where they pass through built-up areas.                                                                      | Shapefile           | 1          | 1   | 0    | 0   | 0       |
| 75    | 473     | DARTFORD BC                | Dartford AQMA No.2                       | An area encompassing London Road,<br>Dartford                                                                                                                                                                                                                  | Digitised           | 0          | 1   | 0    | 0   | 0       |
| 75    | 474     | DARTFORD BC                | Dartford AQMA No.3                       | An area encompassing Dartford Town and a number of approach roads.                                                                                                                                                                                             | Shapefile           | 0          | 1   | 0    | 0   | 0       |
| 75    | 475     | DARTFORD BC                | Dartford AQMA No.4                       | An area encompassing the Bean Interchange between the A2 and A296.                                                                                                                                                                                             | Shapefile           | 0          | 1   | 0    | 0   | 0       |
| 365   | 476     | DUNDEE CITY COUNCIL        | Dundee AQMA                              | An area encompassing the whole of the City of Dundee declared due to breaches of the annual NO2 objective in the vicinity of the following junctions: Victoria Road/Hilltown junction, Logie Street/Loons Road junction, Lochee Road/Dudhope Terrace junction. | Borough<br>boundary | 0          | 1   | 0    | 0   | 0       |
| 77    | 477     | DERBY CITY COUNCIL         | Derby NO2 AQMA No.2:<br>A52              | Sections of the A52, Derby Road and Nottingham Road in Spondon.                                                                                                                                                                                                | Shapefile           | 0          | 1   | 0    | 0   | 0       |
| 43    | 478     | CALDERDALE MBC             | Calderdale AQMA No.3<br>(Hebden Bridge)  | An area along the A646 in Hebden Bridge, commencing adjacent to Bankfoot Terrace and ending adjacent to Station Road.                                                                                                                                          | MapInfo             | 0          | 1   | 0    | 0   | 0       |

| 1 A ID | AOMA ID | LOCAL AUTH           | TITLE                | DESCRIPTIO                                                                               | PROCESSING | NEW REVISE | NO2 | PM10   | SO2 | BENZENE |
|--------|---------|----------------------|----------------------|------------------------------------------------------------------------------------------|------------|------------|-----|--------|-----|---------|
| _LA_ID | AQMA_ID | LOCAL_AUTH           | IIILE                | An area encompassing parts Kings Road,                                                   | PROCESSING | NEW_REVISE | NO2 | PINITU | 502 | BENZENE |
|        |         | NORTH EAST           |                      | part of Pelham Road and Part of Hawthorn                                                 |            |            |     |        |     |         |
| 175    | 479     | LINCOLNSHIRE         | Immingham AQMA       | Avenue in Immingham.  An area encompassing Brook Street,                                 | MapInfo    | 0          | 0   | 1      | 0   | 0       |
|        |         |                      |                      | Colchester between (and including) the                                                   |            |            |     |        |     |         |
| 64     | 480     | COLCHESTER BC        | Colchester AQMA No.2 | junctions with Walpole Road and East Hill.  An area encompassing St John's Road          | MapInfo    | 0          | 1   | 0      | 0   | 0       |
|        |         |                      |                      | Edinburgh from just east of the junction with the B701 to just east of the junction with |            |            |     |        |     |         |
| 370    | 481     | CITY OF EDINBURGH    | Edinburgh AQMA No.2  | Kaimes Road.                                                                             | Shapefile  | 0          | 1   | 0      | 0   | 0       |
|        |         |                      |                      |                                                                                          |            |            |     |        |     |         |
| 251    | 482     | SOUTH TYNESIDE MBC   | AQMA No.1            | An area encompassing parts of Bolden Lane and Stanhope Road in South Shields.            | MapInfo    | 0          | 1   | 0      | 0   | 0       |
|        | 402     | COOTTI TINEGIDE MIDO | 710(11/11/10.1       | An area encompassing sections of Leam                                                    | Wapinio    | Ü          |     |        |     |         |
|        |         |                      |                      | Lane either side of the Lindisfarne Roundabout, and the A19 from just south of           |            |            |     |        |     |         |
|        |         |                      |                      | the roundabout northwards along the                                                      |            |            |     |        |     |         |
| 251    | 483     | SOUTH TYNESIDE MBC   | AQMA No.2            | approach to the Tyne Tunnel                                                              | MapInfo    | 0          | 1   | 0      | 0   | 0       |
|        |         |                      |                      | An area encompassing the junction of                                                     |            |            |     |        |     |         |
| 30     | 484     | BRADFORD MBC         | AQMA No.1            | Manchester Road and Mayo Avenue, Bradford.                                               | Shapefile  | 0          | 1   | 0      | 0   | 0       |
|        | 404     | BRADI ORD WIBC       | AQIVIA NO. I         |                                                                                          | Shapelile  | 0          | ļ   | 0      | 0   | 0       |
|        |         |                      |                      | An area encompassing the junction of Manningham Lane and Queens Road,                    |            |            |     |        |     |         |
| 30     | 485     | BRADFORD MBC         | AQMA No.2            | Bradford.                                                                                | Shapefile  | 0          | 1   | 0      | 0   | 0       |
|        |         |                      |                      |                                                                                          |            |            |     |        |     |         |
|        |         |                      |                      | An area encompassing a number of                                                         |            |            |     |        |     |         |
| 20     | 400     | DDADEODD MDC         | AOMA Na O            | properties on Thornton Road, Bradford, in                                                | Chanafila  | 0          | 4   | 0      |     | 0       |
| 30     | 486     | BRADFORD MBC         | AQMA No.3            | the vicinity of its junction with Princess Way.                                          | Shapefile  | 0          | 1   | 0      | 0   | 0       |
|        |         |                      |                      | An area encompassing the junction of Shipley Airedale Road and Church Bank on            |            |            |     |        |     |         |
| 30     | 487     | BRADFORD MBC         | AQMA No.4            | the inner ring road in Bradford.                                                         | Shapefile  | 0          | 1   | 0      | 0   | 0       |
|        |         |                      |                      | An area encompassing a couple of                                                         | ·          |            |     |        |     |         |
|        |         | REIGATE AND BANSTEAD |                      | residential properties immediately to the north of the junction of the A240 (Reigate     |            |            |     |        |     |         |
| 204    | 489     | BC BC                | AQMA No.8            | Road) and A2022 (Fir Tree Road).                                                         | Shapefile  | 0          | 1   | 0      | 0   | 0       |
|        |         |                      |                      | An area encompassing Hospital Street                                                     |            |            |     |        |     |         |
|        | 45-     |                      |                      | (A534) between the junctions with London                                                 |            | _          | _   | _      |     | _       |
| 445    | 490     | Cheshire East        | Nantwich AQMA        | Road and Prachitts Row.                                                                  | Shapefile  | 0          | 1   | 0      | 0   | 0       |
| 161    | 491     | MID DEVON DC         | Cullomaton ACMA      | An area encompassing the entire built-up area of the town of Cullompton.                 | Shapefile  | 0          | 1   | 0      | 0   | 0       |
| 161    | 491     | INIID DE VON DC      | Cullompton AQMA      | area or the town or Cullompton.                                                          | Shapellie  | U          | I   | U      | U   | U       |

| LA_ID | AQMA_ID | LOCAL_AUTH                | TITLE                          | DESCRIPTIO                                                                                                                                                                                                                                        | PROCESSING                           | NEW_REVISE | NO2 | PM10 | SO2 | BENZENE |
|-------|---------|---------------------------|--------------------------------|---------------------------------------------------------------------------------------------------------------------------------------------------------------------------------------------------------------------------------------------------|--------------------------------------|------------|-----|------|-----|---------|
| 228   | 492     | SEVENOAKS DC              | AQMA No.6 (M25-<br>PM10)       | An area encompassing part of the M25 motorway, west of Junction 5.                                                                                                                                                                                | MapInfo                              | 0          | 0   | 1    | 0   | 0       |
| 330   | 493     | LONDON BOROUGH OF BROMLEY | Bromley AQMA                   | 8 wards in NNW of Borough                                                                                                                                                                                                                         | Shapefile_from_<br>gla               | 0          | 1   | 0    | 0   | 0       |
| 48    | 494     | Carlisle City Council     | AQMA No.2                      | An area encompassing Currock Street and the properties immediately to the west of it, between the junction with James St/Water St and Crown St.                                                                                                   | Shapefile                            | 0          | 1   | 0    | 0   | 0       |
| 306   | 495     | WEST DORSET DC            | Chideock AQMA                  | An area encompassing the A35 through the vilage of Chideock, and any buildings (and their associated curtilage) within 15 metres of the road centreline.                                                                                          | Shapefile                            | 0          | 1   | 0    | 0   | 0       |
| 381   | 496     | PERTH AND KINROSS         | Perth AQMA                     | An area encompassing the main built-up area of Perth.                                                                                                                                                                                             | Shapefile                            | 0          | 1   | 1    | 0   | 0       |
| 289   | 497     | UTTLESFORD DC             | Uttlesford AQMA No.1           | An area extending 75m in all directions from the centre of the junction of High Street and George Street in Saffron Walden.                                                                                                                       | Generated from centred points (X, Y) | 0          | 1   | 0    | 0   | 0       |
| 289   | 498     | UTTLESFORD DC             | Uttlesford AQMA No.2           | An area extending 50m in all directions from the centre of the junction of High Street and Castle Street in Saffron Walden.                                                                                                                       | Generated from centred points (X, Y) | 0          | 1   | 0    | 0   | 0       |
| 289   | 499     | UTTLESFORD DC             | Uttlesford AQMA No.3           | An area extending 50m in all directions from the centre of the junction of Thaxted Road, East Street and Radwinter Road in Saffron Walden.                                                                                                        | Generated from centred points (X, Y) | 0          | 1   | 0    | 0   | 0       |
| 196   | 500     | PETERBOROUGH CITY COUNCIL | AQMA No.1                      | Two rural areas near Flag Fen, to the east of Peterborough between the City and Whittlesey. Declared due to emissions from the brickworks outside the Local Authority area at Whittlesey.                                                         | Shapefile                            | 0          | 0   | 0    | 1   | 0       |
| 93    | 501     | EAST STAFFORDSHIRE DC     | Burton-Upon-Trent<br>AQMA No.1 | An area of Burton-Upon-Trent along Derby Rd, Derby St, part of Princess Way Roundabout, Horninglow St, Horninglow Rd, Bridge St, Wellington St, part of Borough Rd, part of Wellington St roundabout, part of Waterloo St and part of Byrkley St. | Shapefile                            | 0          | 1   | 0    | 0   | 0       |
| 93    | 502     | EAST STAFFORDSHIRE DC     | Burton-Upon-Trent<br>AQMA No.2 | An area encompassing St Peters Bridge roundabout and part of St Peters St in Stapenhill in Burton-upon-Trent.                                                                                                                                     | Shapefile                            | 0          | 1   | 0    | 0   | 0       |

| _LA_ID | AQMA_ID | LOCAL_AUTH                  | TITLE                                       | DESCRIPTIO                                                                                                                                                                                                          | PROCESSING | NEW_REVISE | NO2 | PM10 | SO2 | BENZENE |
|--------|---------|-----------------------------|---------------------------------------------|---------------------------------------------------------------------------------------------------------------------------------------------------------------------------------------------------------------------|------------|------------|-----|------|-----|---------|
| 236    | 503     | SOUTH CAMBRIDGESHIRE DC     | A14 Corridor AQMA                           | An area along the A14 between Bar Hill and Milton.                                                                                                                                                                  | Shapefile  | 0          | 1   | 0    | 0   | 0       |
| 59     | 504     | CHICHESTER DC               | Chichester (St Pancras)<br>AQMA             | An area along St Pancras Road, Chichester between                                                                                                                                                                   | Shapefile  | 0          | 1   | 0    | 0   | 0       |
| 59     | 505     | CHICHESTER DC               | Chichester (Orchard St)<br>AQMA             | An area along Orchard Street, Chichester.                                                                                                                                                                           | Shapefile  | 0          | 1   | 0    | 0   | 0       |
| 59     | 506     | CHICHESTER DC               | Chichester (Stockbridge<br>Roundabout) AQMA | An area encompassing the Stockbridge Roundabout at                                                                                                                                                                  | Shapefile  | 0          | 1   | 0    | 0   | 0       |
| 322    | 507     | WYCHAVON DC                 | Port Street (Evesham)<br>AQMA               | An area along the length of Port Street between Waterside and Shor Street.                                                                                                                                          | Shapefile  | 0          | 1   | 0    | 0   | 0       |
| 100    | 508     | EPSOM & EWELL BC            | Ewell AQMA                                  | An area encompassing the section of High Street, Ewell between the mini-roundabout at the junction of High Street and Cheam Road, and 15 metres south of the junction between Spring Street and High Street, Ewell. | Shapefile  | 0          | 1   | 0    | 0   | 0       |
| 80     | 509     | DONCASTER MBC               | M18/A638 Hatchell<br>Wood Cantley.          | Hatchell Wood area of Cantley, adjacent to the M18.                                                                                                                                                                 | Shapefile  | 0          | 1   | 0    | 0   | 0       |
| 43     | 510     | CALDERDALE MBC              | Calderdale AQMA No.4<br>(Luddendenfoot)     | An area following part of the Burnley Road through Luddendenfoot.                                                                                                                                                   | MapInfo    | 0          | 1   | 0    | 0   | 0       |
| 43     | 511     | CALDERDALE MBC              | Calderdale AQMA No.5 (Stump Cross)          | An area encompassing parts of the Bradford and Leeds Roads and surrounding properties in Stump Cross, Halifax.                                                                                                      | MapInfo    | 0          | 1   | 0    | 0   | 0       |
| 43     | 512     | CALDERDALE MBC              | Calderdale AQMA No.6<br>(Brighouse)         | An area encompassing the main roads and surrounding buildings in the centre of Brighouse.                                                                                                                           | MapInfo    | 0          | 1   | 0    | 0   | 0       |
| 60     | 513     | CHILTERN DC                 | Chesham AQMA                                | An area encompassing buildings along parts of Broad Street and Berkhampstead Road in Chesham.                                                                                                                       | Shapefile  | 0          | 1   | 0    | 0   | 0       |
| 23     | 514     | BOLSOVER DC                 | Barlborough AQMA<br>No.2                    | An area encompassing 5 residential dwellings on Orchard Close, Barlborough where the western property boundaries border the M1.                                                                                     | Shapefile  | 0          | 1   | 0    | 0   | 0       |
| 189    | 515     | NUNEATON AND<br>BEDWORTH BC | Leicester Road Gyratory<br>AQMA             | An area of Nuneaton centred on the Leicester Road Gyratory system and incoporating sections of the Leicester, Old Hinckley and Weddington Roads.                                                                    | Shapefile  | 0          | 1   | 0    | 0   | 0       |

| LA_ID | AQMA_ID | LOCAL_AUTH             | TITLE                         | DESCRIPTIO                                                                                                                                                                                                                                      | PROCESSING | NEW_REVISE | NO2 | PM10 | SO2 | BENZENE |
|-------|---------|------------------------|-------------------------------|-------------------------------------------------------------------------------------------------------------------------------------------------------------------------------------------------------------------------------------------------|------------|------------|-----|------|-----|---------|
| 89    | 516     | EAST HERTFORDSHIRE DC  | Hertford AQMA                 | An area encompassing a number of properties around the junction of Dunmow Road, Hockerill Street, London Road and Stanstead Road in Hertford.                                                                                                   | Shapefile  | 0          | 1   | 0    | 0   | 0       |
| 290   | 517     | Vale of White House DC | Abingdon AQMA                 | An area encompassing properties along the main rd system in the centre of Abingdon. This includes part or all of Stret St, Bridge St, High St, Stratton Way, Vineyeard, West St Helens St, Ock St and Bath St                                   | Shapefile  | 0          | 1   | 0    | 0   | 0       |
| 373   | 519     | CITY OF GLASGOW        | Parkhead Cross AQMA           | An area encompassing Parkhead Cross junction and parts of the streets leading into it and the properties fronting on to the streets.                                                                                                            | Shapefile  | 0          | 1   | 0    | 0   | 0       |
| 373   | 520     | CITY OF GLASGOW        | Byres Rd/Dumbarton Rd<br>AQMA | An area encompassing properties along either side of Byres Road and Dumbarton Road, and along some of the streets running off them.                                                                                                             | Shapefile  | 0          | 1   | 0    | 0   | 0       |
| 81    | 521     | DOVER DC               | High Street/Ladywell<br>AQMA  | An area encompassing roads and properties between the junction of Effingham Crescent/High Street, and Priory Hill/High Street.                                                                                                                  | Shapefile  | 0          | 1   | 0    | 0   | 0       |
| 221   | 522     | Wiltshire Council      | London Road AQMA              | N.A.                                                                                                                                                                                                                                            | Shapefile  | 0          | 1   | 0    | 0   | 0       |
| 103   | 523     | FAREHAM BC             | Portland Street AQMA          | An area encompassing residential properties and the Sacred Heart Catholic Church on Portland Street.                                                                                                                                            | Shapefile  | 0          | 1   | 0    | 0   | 0       |
| 82    | 524     | Dudley MBC             | Dudley AQMA                   | The Dudley Borough AQMA includes the whole area covered by the Dudley Borough Boundary. 9 areas where the annual mean objective for nitrogen dioxide have been identified and these will provide the focus for the new air quality action plan. | Shapefile  | 1          | 1   | 0    | 0   | 0       |
| 403   | 525     | MONMOUTHSHIRE COUNTY   | Chepstow AQMA                 | An area encompassing properties either side of the A48, between the roundabout with the A466 to the west and extending east just beyound the junction with the B4293 at Hardwick Terrace.                                                       | Digitised  | 0          | 1   | 0    | 0   | 0       |
| 99    | 526     | Epping Forest DC       | Epping Forest AQMA            | An area encompassing a number of properties (37-49 Odd) on the High Street, Epping opposite the junction with Half Moon Lane                                                                                                                    | PDF        | 0          | 1   | 0    | 0   | 0       |

| LA_ID | AQMA_ID | LOCAL AUTH                           | TITLE                                  | DESCRIPTIO                                                                                                                                                        | PROCESSING | NEW REVISE | NO2 | PM10   | SO2 | BENZENE |
|-------|---------|--------------------------------------|----------------------------------------|-------------------------------------------------------------------------------------------------------------------------------------------------------------------|------------|------------|-----|--------|-----|---------|
| EA_ID | AWMA_ID | LOCAL_AUTH                           | IIIEE                                  | An area of Brixham town centre including the Town Hall, Bank Lane, Brewery Lane, Market Street, Middle Street and Bolton Cross It also extends along New Road and | TROCESSING | NEW_KEVIOL | NOZ | T WITO | 302 | BENZENE |
| 284   | 527     | TORBAY BC                            | Brixham AQMA                           | along the quay, encompassing New Fish<br>Quay, East Quay and parts of Overgang<br>Road.                                                                           | MapInfo    | 1          | 1   | 0      | 0   | 0       |
| 408   | 528     | RHONDDA CYNON TAFF<br>COUNTY BOROUGH | Tonteg - Church Village<br>(A473) AQMA | An area encompassing properties along both sides of the A473 through Tonteg, Church Village, Llantwit Fardre.                                                     | MapInfo    | 0          | 1   | 0      | 0   | 0       |
| 408   | 529     | RHONDDA CYNON TAFF<br>COUNTY BOROUGH | Aberdare Town Centre                   | An area in Aberdare Town Centre encompassing a number of properties along Canon St, Cardiff St, Commercial St, Market St and Victoria Square.                     | MapInfo    | 0          | 1   | 0      | 0   | 0       |
| 408   | 530     | RHONDDA CYNON TAFF<br>COUNTY BOROUGH | Broadway Town Centre<br>AQMA           | An area encompassing all roadside properties between 29 Broadway and 125 Broadway.                                                                                | MapInfo    | 0          | 1   | 0      | 0   | 0       |
| 408   | 531     | RHONDDA CYNON TAFF<br>COUNTY BOROUGH | Cilfynydd AQMA                         | An area encompassing propereties along Belgrave Terrace, Coronation Terrace, Evans Square, Merthyr Road and Pontshonnorton Road in Cilfynydd.                     | MapInfo    | 0          | 1   | 0      | 0   | 0       |
| 408   | 532     | Rhondda Cynon Taff County<br>Borough | Mwyndy AQMA                            | An area surrounding Lakeside Court, Penstowe.                                                                                                                     | Shapefile  | 1          | 1   | 0      | 0   | 0       |
| 408   | 533     | Rhondda Cynon Taff County<br>Borough | Nantgarw AQMA                          | An area in Nantgarw encompassing the properties at Graig View along the western edge of the A468.                                                                 | Shapefile  | 1          | 1   | 0      | 0   | 0       |
| 408   | 534     | Rhondda Cynon Taff County<br>Borough | Pontypridd AQMA                        | An area in Pontypridd Town Centre encompassing properties along Broadway and the High Street, and extended in 2009 to include Taff Street down to Sardis Road.    | Shapefile  | 1          | 1   | 0      | 0   | 0       |
| 408   | 535     | RHONDDA CYNON TAFF<br>COUNTY BOROUGH | Tylorstown AQMA                        | An area encompassing properties along both sides of East Road, Tylorstown, between numbers 7 and 254 to the north and number 31 to the south.                     | Digitised  | 0          | 1   | 0      | 0   | 0       |
|       |         |                                      |                                        |                                                                                                                                                                   |            |            |     |        |     |         |
| 435   | 536     | Newtownabbey                         | AQMA No.2 (Ballyclare)                 | An area comprising 2-83 Main Steet,<br>Ballyclare                                                                                                                 | PDF        | 0          | 1   | 0      | 0   | 0       |
| 435   | 537     | Newtownabbey                         | AQMA No.3 (Elmfield)                   | An area comprising 178-202 Antrim Road (even numbers only), Glengormley                                                                                           | PDF        | 0          | 1   | 0      | 0   | 0       |

| LA_ID | AQMA_ID | LOCAL AUTH             | TITLE                  | DESCRIPTIO                                                                            | PROCESSING           | NEW REVISE | NO2 | PM10 | SO2 | BENZENE |
|-------|---------|------------------------|------------------------|---------------------------------------------------------------------------------------|----------------------|------------|-----|------|-----|---------|
|       |         | _                      |                        | An area encompassing the A6 between                                                   |                      | _          |     |      |     |         |
|       |         |                        |                        | North Road and Booth's supermarket access road, and Market Street between the         |                      |            |     |      |     |         |
| 142   | 538     | LANCASTER CITY COUNCIL | Carnforth AQMA         | iunction with the A6 and Haws Hill.                                                   | Shapefile            | 0          | 1   | 0    | 0   | 0       |
| 172   | 000     | E/MO/MILE OF F COCHOIL | Camiorary              | A area around the junctions of Briercliffe                                            | опареше              |            |     | Ů    |     | Ü       |
|       |         |                        |                        | Road with Colne Road and Swinless Street                                              |                      |            |     |      |     |         |
| 41    | 539     | BURNLEY BC             | Duke Bar AQMA          | in Burnley.                                                                           | Shapefile            | 0          | 1   | 0    | 0   | 0       |
|       |         |                        |                        | An area encompassing the eastern end of                                               |                      |            |     |      |     |         |
|       |         |                        |                        | Church St from the junction of Perry St and Park Rd up to western end of Church St to |                      |            |     |      |     |         |
|       |         |                        |                        | the junction with Market Sqaure and Scotch                                            |                      |            |     |      |     |         |
| 427   | 540     | Dungannon              | Church Street AQMA     | St                                                                                    | PDF                  | 0          | 1   | 0    | 0   | 0       |
|       |         |                        |                        | An area encompassing two properties                                                   |                      |            |     |      |     |         |
| 407   | F 44    | Davis Causti.          | New Road (Newton)      | adjacent to the Dolfor junction on New Road                                           | Chanafila            | 0          | 1   | 0    | 0   | 0       |
| 407   | 541     | Powys County           | AQMA                   | in Newton, Powys  An area encompassing the A5 Watling                                 | Shapefile            | 0          | 1   | 0    | 0   | 0       |
|       |         |                        |                        | Street between the junction with the A34                                              |                      |            |     |      |     |         |
|       |         |                        |                        | Walsall Road and the district boundary with                                           |                      |            |     |      |     |         |
|       |         |                        |                        | South Staffordshire, and the stretch of the                                           |                      |            |     |      |     |         |
|       |         |                        |                        | A460 Wolverhampton Road between the junction with the A5 Watling Street and the       |                      |            |     |      |     |         |
| 45    | 542     | CANNOCK CHASE DC       | Cannock Chase AQMA     | district                                                                              | Shapefile            | 0          | 1   | 0    | 0   | 0       |
|       | 542     | GAINIOCK GHAGE DO      | Carriock Orlase AQIVIA | district                                                                              | '                    | U          | '   | U    |     | 0       |
| 148   | 543     | Lincoln City Council   | Lincoln PM10 AQMA      | An area encompassing the whole borough                                                | Shapefile (polyline) | 0          | 0   | 1    | 0   | 0       |
| 140   | 545     | Lincoln City Council   | LINCOIN FIVITO AQIVIA  | An area encompassing the whole bolough  An area encompassing roads and propertied     | (polyline)           | U          | U   |      | U   | U       |
|       |         |                        |                        | fronting parts of Kingsthorpe Grove,                                                  |                      |            |     |      |     |         |
|       |         |                        |                        | Harborough Road, Cranford Terrace,                                                    |                      |            |     |      |     |         |
|       |         |                        | Northampton AQMA       | Alexandra Terrace and Boughton Green                                                  |                      |            |     |      |     |         |
| 186   | 544     | Northampton BC         | No.4                   | Road.                                                                                 | Shapefile            | 1          | 1   | 0    | 0   | 0       |
|       |         |                        |                        |                                                                                       |                      |            |     |      |     |         |
|       |         |                        |                        | An area encompassing 2 kilometre squares                                              |                      |            |     |      |     |         |
| 376   | 545     | Midlothian Council     | Pathhead AQMA          | surrounding the village of Pathead                                                    | Shapefile            | 0          | 0   | 1    | 0   | 0       |
|       |         |                        |                        | An anumber of individual houses comprising 7 Sandyholme Way, 3 Sandyholme Way, 5      |                      |            |     |      |     |         |
|       |         |                        | AQMA No.4              | Sandyholme Way, 3 Sandyholme Way, 5 Sandyholme Way, 14                                |                      |            |     |      |     |         |
| 435   | 546     | Newtownabbey           | (Sandyknowes)          | Sandyholme Park                                                                       | PDF                  | 0          | 1   | 0    | 0   | 0       |
|       |         |                        |                        | An area encompassing a number of                                                      |                      |            |     |      |     |         |
|       |         |                        |                        | properties to the west of the A34, Lower                                              |                      |            |     |      |     |         |
| 445   | E 47    | Chashira Fast          | Congleton AQMA No.5    | Heath in Congleton, near the junction with                                            | Chanafila            |            | 4   |      |     |         |
| 445   | 547     | Cheshire East          | (Lower Heath)          | Dane Bank Avenue                                                                      | Shapefile            | 0          | 1   | 0    | 0   | 0       |
|       |         |                        |                        | An area encompassing a number of                                                      |                      |            |     |      |     |         |
| 4.45  | 5.40    | 0, 1, 5,               | Congleton AQMA No.6    | properties adjacent to Junction 17 of the M6                                          | 0, "                 |            |     |      |     |         |
| 445   | 548     | Cheshire East          | (Sandbach)             | at Sandbach                                                                           | Shapefile            | 0          | 1   | 0    | 0   | 0       |

| LA_ID | AQMA_ID | LOCAL AUTH               | TITLE                              | DESCRIPTIO                                                                                                                                                                                 | PROCESSING           | NEW REVISE | NO2 | PM10 | SO2 | BENZENE |
|-------|---------|--------------------------|------------------------------------|--------------------------------------------------------------------------------------------------------------------------------------------------------------------------------------------|----------------------|------------|-----|------|-----|---------|
| 293   | 549     | Walsall MBC              | Chuckery AQMA (PM10)               | An area encompassing a number of properties around Nutmeg Grive, near the junctions of Beacon Street and Lincoln Rd in Chuckery, Walsall                                                   | Shapefile            | 0          | 0   | 1    | 0   | 0       |
| 445   | 550     | Cheshire East            | Chester Road AQMA                  | An area along the length of the A556<br>Chester Rd, Mere-btw the roundbaout with<br>A56 Lymm Rd to the north and Junction19 of<br>the M6 to the south                                      | Shapefile (polyline) | 0          | 1   | 0    | 0   | 0       |
| 290   | 551     | Vale of White House DC   | Botley AQMA                        | An area encompassing a number of properties in Westminster Way, Coles Court, Stanley Close and along the Southern Bypass                                                                   | Shapefile            | 0          | 1   | 0    | 0   | 0       |
| 8     | 552     | Aylesbury Vale DC        | Friarage Road AQMA                 | An area encompassing a number of properties along the A418 (Friarage Road and Oxford Road ) in Aylesbury.                                                                                  | Shapefile            | 0          | 1   | 0    | 0   | 0       |
| 8     | 553     | Aylesbury Vale DC        | Stoke Road AQMA                    | An area encompassing the junction of the A413 Wnedover Road, Walton St, and B4443 Stoke Road in Aylesbury.                                                                                 | Shapefile            | 0          | 1   | 0    | 0   | 0       |
| 252   | 554     | Southampton City Council | AQMA No.7 (Millbrook<br>Road West) | An area encompassing properties and land along Millbrook Rd west, from the junction with Foundry Lane up to the junction with Regents Park Rd                                              | Shapefile            | 0          | 1   | 0    | 0   | 0       |
| 252   | 555     | Southampton City Council | AQMA No.8<br>(Commercial Road)     | An area encompassing properties and land along Commercial Road, from the junction with Havelock Rd extending West along Commercial Rd to the junction with Water Lane                      | Shapefile            | 0          | 1   | 0    | 0   | 0       |
| 108   | 556     | Gateshead MBC            | Gateshead AQMA No.2 (Birtley)      | An area encompassing properties along the western side of Portobello Terrace/Penshaw View, Birtley                                                                                         | PDF                  | 0          | 1   | 0    | 0   | 0       |
| 10    | 557     | BARNSLEY MBC             | Barnsley AQMA No.4                 | An area encompassing the southbound carriageway of the A61 Harborough Hill Road from the "PC World" gyratory to the southbound slip road of the A61 near to its junction with Queens Road. | Mapinfo              | 0          | 1   | 0    | 0   | 0       |
| 68    | 559     | Cotswold DC              | Birdlip AQMA                       | An area encompassing the junction of the A417 and A436 at Birdlip Roundabout, including nearby properties                                                                                  | PDF                  | 0          | 1   | 0    | 0   | 0       |
| 292   | 560     | Wakefield City MBC       | Castleford AQMA                    | An area of Castleford around the A6032 and A656                                                                                                                                            | CFD dataset          | 0          | 1   | 0    | 0   | 0       |

| LA_ID | AQMA_ID | LOCAL_AUTH                | TITLE                                     | DESCRIPTIO                                                                                                              | PROCESSING  | NEW_REVISE | NO2 | PM10 | SO2 | BENZENE |
|-------|---------|---------------------------|-------------------------------------------|-------------------------------------------------------------------------------------------------------------------------|-------------|------------|-----|------|-----|---------|
| 292   | 561     | Wakefield City MBC        | Fetaherstone AQMA                         | An area encompassing the junction of the A645 Wakefield/Pontefract Rd and Station Lane/Girnhall Lane in Featherstone    | CFD Dataset | 0          | 1   | 0    | 0   | 0       |
| 292   | 562     | Wakefield City MBC        | Pontefract AQMA                           | An area in central Pontefract surrounding the junction of A639 Jubilee Way/Mill Hill Rd and A645 Wakefield Rd/Southgate | CAD dataset | 0          | 1   | 0    | 0   | 0       |
| 292   | 563     | Wakefield City MBC        | Knottingley AQMA                          | An area encompassing the area of Knottingley, east of Wakefield near the junction of the A1(M) and M62                  | CAD dataset | 0          | 1   | 0    | 0   | 0       |
| 48    | 564     | Carlisle City Council     | AQMA No.3                                 | An area encompassing Wigton Road between Crummock Street and Ashley Street.                                             | Shapefile   | 0          | 1   | 0    | 0   | 0       |
| 48    | 565     | Carlisle City Council     | AQMA No.4                                 | An area long the north side if the A595 at Bridge Street, northbound from the junction with Shaddongate.                | Shapefile   | 0          | 1   | 0    | 0   | 0       |
| 48    | 566     | Carlisle City Council     | AQMA No.5                                 | An area encompassing the junction of Dalston Road and Junction Street.                                                  | Shapefile   | 0          | 1   | 0    | 0   | 0       |
| 48    | 567     | Carlisle City Council     | AQMA No.6                                 | An area encompassing part of London Road and properties on either side near the junction with Blake Street.             | Shapefile   | 0          | 1   | 0    | 0   | 0       |
| 147   | 568     | Lichfield DC              | A5 Muckley Corner<br>AQMA (no.1)          | An area encompassing the Muckley Corner<br>Roundabout on the A5 along with a number<br>of surrounding buildings         | Shapefile   | 0          | 1   | 0    | 0   | 0       |
| 393   | 569     | Caerphilly County Borough | Caerphilly Town Centre<br>AQMA            | An area encompassing a number of properties along Alifton Street, Whilte street and Bartlett Street in Caerphilly.      | Shapefile   | 0          | 1   | 0    | 0   | 0       |
| 37    | 570     | Broadland DC              | Upper Hellesdon AQMA                      | An area encompassing the junction of the A140 and A1042 ("Bottoms Up" Gyratory), in Upper Hellesdon, Norwich            | Shapefile   | 0          | 1   | 0    | 0   | 0       |
| 283   | 571     | Tonbridge & Malling BC    | Tonbridge and Malling -<br>Aylesford AQMA | An area encompassing the A20 London Rd in Aylesford, including the junction with Hall Rd and Mills Rd                   | Shapefile   | 0          | 1   | 0    | 0   | 0       |
| 283   | 572     | Tonbridge & Malling BC    | Tonbridge and Malling -<br>Larkfield AQMA | An area encompassing the A20 London Rd in East Malling, Larksfield and Dittn, including the New Hythe Lane              | Shapefile   | 0          | 1   | 0    | 0   | 0       |

| LA_ID | AQMA ID | LOCAL AUTH                    | TITLE                             | DESCRIPTIO                                                                                                                                                     | PROCESSING | NEW REVISE | NO2 | PM10 | SO2 | BENZENE |
|-------|---------|-------------------------------|-----------------------------------|----------------------------------------------------------------------------------------------------------------------------------------------------------------|------------|------------|-----|------|-----|---------|
| 296   | 573     | Warwick DC                    | Warwick Road<br>(Kenilworth) AQMA | An area encompassing all properties along Warwick Rd, Kenilworth neyween the junctions with Station Road and Waverley Road                                     | JPEG       | 0          | 1   | 0    | 0   | 0       |
| 296   | 574     | Warwick DC                    | New Street (Kenilworth)<br>AQMA   | An area encompassing all properties fronting<br>New St, Kenilworth from the junction with<br>Bridge St/FieldgateLane up to (and<br>including) No.17 New Street | JPEG       | 0          | 1   | 0    | 0   | 0       |
| 140   | 575     | Kirklees MBC                  | Kirklees AQMA                     | An area encompassing properties along two sections of the A62 Leeds Road, in the vicinity of the junctions with the A6107 Bradley Road, and with the A644      | Shapefile  | 0          | 1   | 0    | 0   | 0       |
| 445   | 576     | Cheshire East                 | Nantwich Road AQMA<br>(Crewe)     | An area encompassing the Nantwich Road (A534) between the junctions with Walthall St and Pedley Street                                                         | Digitised  | 0          | 1   | 0    | 0   | 0       |
| 372   | 577     | Fife Council                  | Bonnygate AQMA                    | An area of central Cupar centred on Bonnygate (A91)                                                                                                            | Shapefile  | 0          | 1   | 1    | 0   | 0       |
| 386   | 578     | South Lanarkshire             | Whirlies Roundabout<br>AQMA       | Ab area around the Whirlies Roundabout,<br>East Kilbride between the A725, A749 and<br>B783, extending along all the roads leading<br>in to the roundabout     | Polyline   | 0          | 0   | 1    | 0   | 0       |
| 204   | 579     | Reigate and Banstead BC       | AQMA No.10                        | An area encompassing all properties facing on to part of the A23 in Merstham.                                                                                  | Shapefile  | 0          | 1   | 0    | 0   | 0       |
| 415   | 580     | Armagh                        | Armagh AQMA                       | An area encompassing the A29 and A3 in Armagh, running from Railway Stree in the N, along Lonsdale Rd, Mall West and along Barrack St in the South             | PDF        | 0          | 1   | 0    | 0   | 0       |
| 165   | 581     | Milton Keynes Council         | Olney AQMA                        | An area in Olney encompassing all properties fronting Bridge Street and High Street South, and also including part of Market Place                             | Shapefile  | 0          | 1   | 0    | 0   | 0       |
|       |         | ,                             |                                   | An area incorporating the High Street (from the White Hart Hotel), in Newmarket, to the Clock Tower gyratory and Old Station Road                              | ·          |            |     |      |     |         |
| 105   | 582     | Forest Heath District Council | Newmarket AQMA                    | up to the junction with Rous Road.  An area encompassing Brook Street, Watlington from the Gorwell junction to the Watcombe Road junction, and the length of   | Shapefile  | 1          | 1   | 0    | 0   | 0       |

| _LA_ID | AQMA_ID | LOCAL_AUTH                                | TITLE                             | DESCRIPTIO                                                                                                                                                             | PROCESSING | NEW_REVISE | NO2 | PM10 | SO2 | BENZENE |
|--------|---------|-------------------------------------------|-----------------------------------|------------------------------------------------------------------------------------------------------------------------------------------------------------------------|------------|------------|-----|------|-----|---------|
| 268    | 584     | Swale Borough Council                     | Newington AQMA                    | An area encompassing those parts of London Road and High Street, Newington where the speed limit is 30mph.                                                             | PDF        | 1          | 1   | 0    | 0   | 0       |
|        |         |                                           |                                   | An area encompassing the High Street from the junction at Grosvenor Street through to the lower part of Bath Road where it meets                                       | 0. (1)     |            |     |      |     |         |
| 54     | 586     | Cheltenham Borough Council                | Cheltenham AQMA  Tewkesbury Town  | the junction Bath Street and Vernon Place.  An area encompassing parts of Tewkesbury town centre, including parts of High Street, Barton Streetm Church Street and the | Shapefile  | 1          | 1   | 0    | 0   | 0       |
| 279    | 587     | TEWKESBURY BC                             | Centre AQMA                       | Eastern Relief Road.                                                                                                                                                   | Shapefile  | 1          | 1   | 0    | 0   | 0       |
| 256    | 589     | St Helens Metropolitan<br>Borough Council | M6 AQMA (No.1)                    | An area encompassingthe M6 for its entire length within the borough.                                                                                                   | Shapefile  | 1          | 1   | 0    | 0   | 0       |
| 256    | 590     | St Helens Metropolitan<br>Borough Council | Newton High Street<br>AQMA (No.2) | High Street Newton le Willows (A49) between the junctions of Ashton Road and Church Street.                                                                            | Shapefile  | 1          | 1   | 0    | 0   | 0       |
| 265    | 591     | Suffolk Coastal District Council          | Dooley Inn AQMA                   | An area encompassing the Dooley Inn Public House on Ferry Lane, near to the Port of Felixstowe.                                                                        | Shapefile  | 1          | 1   | 0    | 0   | 0       |
| 186    | 592     | Northampton BC                            | Northampton AQMA<br>No.5          | An area encompassing properties in Wootton Hall Park, Cottesbrooke Gardens, Hermitage Way, Stratford Drive and Chestnut Drive close to the A45 London Road.            | Shapefile  | 1          | 1   | 0    | 0   | 0       |
| 186    | 593     | Northampton BC                            | Northampton AQMA                  | An area encompassing a number of properties in or near Campbell Square at the junction of the A4500 (Grafton Street0 and Regent Street in central Northampton.         | Shapefile  | 1          | 1   | 0    | 0   | 0       |
| 186    | 594     | Northampton BC                            | Northampton AQMA<br>No.7          | An area encompassing number of properties along Barack Road and adjoining streets in Northampton.                                                                      | Shapefile  | 1          | 1   | 0    | 0   | 0       |
| 186    | 595     | Northampton BC                            | Northampton AQMA<br>No.8          | An area encompassing a number of properties along St Micheal's Road and close to the junction on Kettering Road.                                                       | Shapefile  | 1          | 1   | 0    | 0   | 0       |
| 186    | 596     | Northampton BC                            | Northampton AQMA<br>No.9          | An area encompassing the junction of the A5123 (Kettering Road) and A5101 (Park Avenue North).                                                                         | Shapefile  | 1          | 1   | 0    | 0   | 0       |

| LA_ID | AQMA_ID   | LOCAL_AUTH                          | TITLE                  | DESCRIPTIO                                                                                | PROCESSING | NEW REVISE | NO2 | PM10    | SO2 | BENZENE   |
|-------|-----------|-------------------------------------|------------------------|-------------------------------------------------------------------------------------------|------------|------------|-----|---------|-----|-----------|
| LA_ID | AQIIIA_ID | LOCAL_AUTII                         | IIICC                  | An area encompassing a number of                                                          | TROCESSING | NEW_KEVISE | NOZ | 1 10110 | 302 | DLINZLINL |
|       |           |                                     | Northampton AQMA       | properties in Flaxwell Cort close to the A43                                              |            |            |     |         |     |           |
| 186   | 597       | Northampton BC                      | No.10                  | (Lumbertubs Way).                                                                         | Shapefile  | 1          | 1   | 0       | 0   | 0         |
|       |           |                                     |                        | An area encompassing a number of properties in Bowthorpe Close and Billing                |            |            |     |         |     |           |
|       |           |                                     | Northampton AQMA       | Road East close to the A45 (Nene Valley                                                   | 0, "       |            |     |         |     | _         |
| 186   | 598       | Northampton BC                      | No.11                  | Way).  An area encompassing Bridge Street,                                                | Shapefile  | 1          | 1   | 0       | 0   | 0         |
|       |           |                                     |                        | Dolday, North Quay, North Parade, All                                                     |            |            |     |         |     |           |
|       |           |                                     |                        | Saints Road and Newport Street, including all properties whether, residential or          |            |            |     |         |     |           |
|       |           |                                     | Bridge Street/Dolday   | commercial, abutting the pavements of these                                               |            |            |     |         |     |           |
| 320   | 599       | Worcester City Council              | AQMA                   | roads.                                                                                    | Shapefile  | 1          | 1   | 0       | 0   | 0         |
|       |           |                                     |                        | An area encompassing the entire length of Lowesmoor, Lowesmoor Terrace, Rainbow           |            |            |     |         |     |           |
|       |           |                                     |                        | Hill and Astwood Road (up to the junction                                                 |            |            |     |         |     |           |
|       |           |                                     | Lowesmoor/Rainbow Hill | with Bilford Road), including all properties, whether residential or commercial, abutting |            |            |     |         |     |           |
| 320   | 600       | Worcester City Council              | AQMA                   | the pavements of these roads.                                                             | Shapefile  | 1          | 1   | 0       | 0   | 0         |
|       |           |                                     |                        | An area encompassing Newtown Road                                                         |            |            |     |         |     |           |
|       |           |                                     |                        | between its junction with Canterbury Road and the A440, including all properties          |            |            |     |         |     |           |
|       |           |                                     |                        | whether, residential or commercial, abutting                                              |            |            |     |         |     |           |
| 320   | 601       | Worcester City Council              | Newtown Road AQMA      | the pavements of these road.                                                              | Shapefile  | 1          | 1   | 0       | 0   | 0         |
|       |           |                                     |                        | An area encompassing Crosby Road North                                                    |            |            |     |         |     |           |
| 226   | 602       | Sefton Metropolitan Borough Council | AQMA 1                 | (A565) between the junctions with South Road and College Road.                            | Shapefile  | 1          | 0   | 1       | 0   | 0         |
|       | 002       | Council                             | / togeth t             | An area encompassing Princess Way                                                         | Chapolilo  | ,          |     |         |     |           |
|       |           | Sefton Metropolitan Borough         |                        | (A5036) from the Ewart Road flyover up to and including the Roundabout and flyover at     |            |            |     |         |     |           |
| 226   | 603       | Council                             | AQMA 2                 | the junction with Crosby Road South (A565).                                               | Shapefile  | 1          | 1   | 0       | 0   | 0         |
|       |           |                                     |                        | , ,                                                                                       | ·          |            |     |         |     |           |
|       |           | Sefton Metropolitan Borough         |                        | The area around the junction of Millers                                                   |            |            |     |         |     |           |
| 226   | 604       | Council                             | AQMA 3                 | Bridge (A5058) and Derby Road (A565).                                                     | Shapefile  | 1          | 1   | 1       | 0   | 0         |
|       |           |                                     |                        |                                                                                           |            |            |     |         |     |           |
| 263   | 605       | Stratford on Avon District Council  | Studley AQMA           | An area encompassing part of Alcester Road, Studley.                                      | Shapefile  | 1          | 1   | 0       | 0   | 0         |
|       | 000       | Council                             | Olddiey AdiviA         | rodd, Olddiey.                                                                            | Gnapenie   | 1          |     | 0       | 0   | <u> </u>  |
|       |           |                                     |                        | An area encompassing all properties fronting                                              |            |            |     |         |     |           |
| 239   | 607       | South Hams District Council         | Ivybridge AQMA         | on to Western Road, Ivybridge.                                                            | Shapefile  | 1          | 1   | 0       | 0   | 0         |

| LA_ID | AQMA ID | LOCAL AUTH                            | TITLE                       | DESCRIPTIO                                                                                                                                                     | PROCESSING | NEW REVISE | NO2 | PM10 | SO2 | BENZENE |
|-------|---------|---------------------------------------|-----------------------------|----------------------------------------------------------------------------------------------------------------------------------------------------------------|------------|------------|-----|------|-----|---------|
| 239   | 608     | South Hams District Council           | Totnes AQMA                 | An area encompassing all properties fronting on to Bridgetown Hill, Station Road and Ashburton Road in Totnes.                                                 | Shapefile  | 1          | 1   | 0    | 0   | 0       |
|       | 000     | South Harris District Courier         | TOTILES AQIVIA              | Ashburton Road III Tothes.                                                                                                                                     | Shapenie   | '          |     | 0    | 0   | 0       |
| 184   | 609     | North West Leichestershire DC         | Castle Donnington<br>AQMA   | An area encompassing the High Street and Bondgate area of Castle Donnington.                                                                                   | Shapefile  | 1          | 1   | 0    | 0   | 0       |
| 184   | 610     | North West Leichestershire DC         | Coalville AQMA              | An area encompassing parts of Stephonson Way, Broom Leys Road and Bardon Road in Coalville.                                                                    | Shapefile  | 1          | 1   | 0    | 0   | 0       |
| 379   | 611     | North Lanarkshire                     | Harthill AQMA               | An area encompassing land to the West of the village of Harthill, close to the M8 motorway and Tam's Loup Quarry.                                              | Shapefile  | 1          | 0   | 1    | 0   | 0       |
| 324   | 612     | Wyre Borough Council                  | Chapel Street AQMA          | An area encompassing Chapel Street, in Poulton-le-Fylde, along with the junctions with Higher Green/Queens Square, and BreckRoad/Vicarage Road/Ball Street.    | Shapefile  | 1          | 1   | 0    | 0   | 0       |
| 315   | 613     | Royal Borough of Windsor & Maidenhead | Bray/M4 AQMA                | An area encompassing part of Bray around the place where the M4 crosses over the A308 London Road.                                                             | Shapefile  | 1          | 1   | 0    | 0   | 0       |
| 184   | 614     | North West Leichestershire DC         | Copt Oak AQMA               | An area encompassing 10 properties in the part of the village of Copt Oak that lies within the boundaries of NW Leicestershire District Council.               | Shapefile  | 1          | 1   | 0    | 0   | 0       |
| 446   | 615     | Cheshire West and Chester             | Chester AQMA                | An area encompassing the triangle formed by the junction of Tarvin Road (A51), Christleton Road (A5115) and Challinor Street.                                  | Shapefile  | 1          | 1   | 0    | 0   | 0       |
| 178   | 617     | North Lincolnshire                    | Low Santon AQMA             | A small area of land surrounding 3 houses at Low Santon. Santon is a small village adjacent to the North Eastern boundary of the local integrated steel works. | MapInfo    | 1          | 0   | 1    | 0   | 0       |
| 16    | 618     | Bedford Borough Council               | Bedford Town Centre<br>AQMA | An area encompassing the majority of properties within Bedford Town Centre, and incorporating the 2 previous AQMAs in the Town Centre.                         | Shapefile  | 1          | 1   | 0    | 0   | 0       |
| 408   | 619     | Rhondda Cynon Taff County<br>Borough  | Ferndale AQMA               | An area ecompassing properties along High Street and Duffryn Street (to the junction with with Brook Street) in Ferndale.                                      | Shapefile  | 1          | 1   | 0    | 0   | 0       |

| LA_ID | AQMA ID | LOCAL AUTH                           | TITLE                      | DESCRIPTIO                                                                                                                                                                                                                                                     | PROCESSING | NEW REVISE | NO2 | PM10 | SO2 | BENZENE |
|-------|---------|--------------------------------------|----------------------------|----------------------------------------------------------------------------------------------------------------------------------------------------------------------------------------------------------------------------------------------------------------|------------|------------|-----|------|-----|---------|
| 408   | 620     | Rhondda Cynon Taff County<br>Borough | Mountain Ash AQMA          | An area encompassing the New Road/Ffrwd Crescent gyratory, the bridge, and properties along Oxford Street between Pryce Street and Henry Street.                                                                                                               | Shapefile  | 1          | 1   | 0    | 0   | 0       |
| 408   | 621     | Rhondda Cynon Taff County<br>Borough | Llwynypia AQMA             | An area encompassing all roadside properties from 5 Nightingales Bush to 46 Pentrebach Road (alongside the A470).                                                                                                                                              | Shapefile  | 1          | 1   | 0    | 0   | 0       |
| 408   | 622     | Rhondda Cynon Taff County<br>Borough | Nightingales Bush<br>AQMA  | An area encompassing all roadside properties from 5 Nightingales Bush to 46 Pentrebach Road (alongside the A470).                                                                                                                                              | Shapefile  | 1          | 1   | 0    | 0   | 0       |
| 408   | 623     | Rhondda Cynon Taff County<br>Borough | Cymmer AQMA                | An area encompassing properties along both sides of the High Street in Cymmer between the junctions with Brook Street and Glynfach Road.                                                                                                                       | Shapefile  | 1          | 1   | 0    | 0   | 0       |
| 142   | 624     | Lancaster City Council               | Galgate AQMA               | An area encompassing properties along both sides of the A6(Main Road) in Galgate, extending from the railway bridge south of the crossroads, to just north of Whitley Beck Bridge.                                                                             | Shapefile  | 1          | 1   | 0    | 0   | 0       |
| 69    | 625     | Coventry City Council                | Coventry City-Wide AQMA    | An area encompassing all land within the administrative boundaries of the city of Coventry.                                                                                                                                                                    | Shapefile  | 1          | 1   | 0    | 0   | 0       |
| 219   | 626     | Ryedale District Council             | Malton AQMA                | An area in the centre of Malton encompassing properties along the B1248 (Castlegate and Yorkersgate, between Sheepfoot Hill and Market Street), and the B1257 (Wheelgate and Old Maltongate, between Finkle Street and 20m east of the junction with East Moun | PDF        | 1          | 1   | 0    | 0   | 0       |
| 999   | 999     | GREATER MANCHESTER                   | GREATER<br>MANCHESTER AQMA | Large areas of Manchester City Council, Oldham MBC, Rochdale MBC, Salford City Council, Stockport MBC, Tameside MBC and Trafford MBC.                                                                                                                          | Mapinfo    | 0          | 1   | 1    | 0   | 0       |